

AECOM Services Pty Ltd Level 10, Tower Two 727 Collins Street Melbourne VIC 3008 Australia www.aecom.com +61 3 9653 1234 tel +61 3 9654 7117 fax ABN 46 000 691 690

2 December 2021

Matthew Dodd Quarry Manager Holcim (Australia) Pty Ltd Mt. Shamrock Road

Pakenham, Victoria 3810

Dear Matthew

Mt. Shamrock Quarry - Toomuc Valley Slope Inspection, December 2021

1.0 Introduction and Background

AECOM Services Pty Ltd (AECOM) was requested by Holcim (Australia) Pty Ltd (Holcim) to undertake a visual inspection of the slopes adjacent to the Mt Shamrock Quarry in Pakenham as per the requirements of Mt Shamrock Quarry – Environmental Management Plan (EMP) (Section B, subsection 2.5, Version 3, August 2015).

The EMP requires visual inspection of vegetation planting in previously identified landslip areas, inspection of spring and drainage conditions and monitoring of slope conditions related to movements and instability in the Toomuc Valley.

Geraldine Cosset (AECOM – Dam Engineer) completed the inspection on Friday 26November 2021 in the company of David Steel(Holcim), which comprised a walkover survey of the relevant areas as identified in the EMP, which have been inspected on previous occasions by AECOM (Legacy URS). For the avoidance of uncertainty, this letter report refers to and presents the findings from the annual 2021 inspection.

2.0 Geological Setting

The 1:25,000 scale Pakenham geological map (Geological Survey of Victoria, 1985) indicates that the near surface geology at, and surrounding, the Mount Shamrock Quarry consists of the following units in stratigraphic order from youngest to oldest. Indicative geological overlay is presented in Figure 1 (Attachment 1):

- Qa1 Quaternary Alluvium: Quaternary aged (<0.01 Ma) alluvial sediments consisting of silty sands and clays, deposited along the floor of the Toomuc Valley.
- **Tvo Older Volcanics:** Miocene aged (23 5 Ma) Older Volcanics of the Thorpedale Volcanic Group, consisting of a single flow of massive, blue/dark grey olivine rich basalts. It is this unit which is currently quarried at Mt Shamrock. It is noted to have a maximum thickness of ~70 m. The Older Volcanic basalt flow is suggested to have extruded into an ancient river valley which resulted in its current vertical and lateral profile. The ancient valley walls have been weathered and eroded to leave the more resistant basalt as a north-south trending ridgeline.
- **Tew Werribee Formation**, fluvial clays and sand deposits, with trace organic material. Where present this unit underlies the Older Volcanics and will be variable in composition and thickness, but typically thin.
- Dgl Lysterfield Granodiorite: Devonian aged Granodiorite. Regionally extensive intrusive unit locally overlain by Werribee Fm sediments (paleo soil) and the basalts of the Older Volcanics(Tvo)
- S Anderson Creek Siltstone: The basement rock in the region is Silurian aged siltstone and sandstone.

3.0 History of Landslips in the Toomuc Valley

Old landslips observed on the eastern flanks of the Toomuc Valley in the vicinity of the Mt Shamrock Quarry are likely to be natural occurrences with some possibly pre-dating late 1700's. The Geological Survey of Victoria, 1;25,000 scale 1977-1979 Berwick Generalised Slope Map and accompanying engineering geology report which covers the general area identifies that slopes with gradients greater than 14 degrees formed from tertiary clays or granodioritic materials (Paleo soils) were identified as



exhibiting major old landslides. The report notes the slides as being stable at the time, but suggests they could be remobilised and should be treated as hazardous features.

Remobilisation triggers could be one or a combination of the following:

- Land clearance
- Increased water infiltration and/or groundwater rise due to rainfall or man-made causes
- Slope landform reshaping

The debris from earth slide / slip failures is generally considered to be slow moving, and once it reaches an area of shallower profile, it will typically stop.

4.0 Aerial Photography Identified Historical Landslips

- In preparation for the 2021 site inspection a review of Google Earth aerial imagery was undertaken:
- It is noted that, with time, the land areas which comprise the historical landslips have been modified for different reasons; erosion of the slip, land use (predominantly as grazing land), and revegetation (land disturbance facilitating regrowth and/or increased moisture content);
- Notably, many of the slip areas have considerably more vegetation than that observed historically;
- Most of the masses identified in the EMP can be seen on the 2001 Google Earth imagery, 2001 is noted as the earliest dated imagery available on Google Earth;
- With the benefit of reduced vegetation cover in 2001 it is possible to see that a number of the EMP masses are in fact either:
 - Smaller recent remobilisation of much larger historical landslides that encompass a number of the EMP masses (ie Mass 1, 2, 3, 9 and 17); or
 - Smaller recent remobilisation of a larger historical landslide (ie Mass10, Mass12, Mass13).

The outline of large old landslides, originally identified from 2001 Google Earth aerial imagery and updated to overlie geological setting maps and recent flyover mapping has been included on Figure 1 and Figure 2 of Attachment 1, respectively.

Summary of discussion with Holcim

The key observations made by Holcim representatives (Matthew Dodd and David Steele) since the 2018 inspection include:

- There has been no observed change to any masses, nor any new failures observed:
- Several remedial treatments were undertaken which are considered to be performing well;
- Spring 4 within Mass 19 was observed to be overflowing and a pipe was added to convey water downstream. Since then no overtopping was noticed at Spring 4;
- No work has been undertaken on or near the farm dams observed onsite:
- Holcim reported that frequent inspections of the slopes are taking place by site personnel, particularly after heavy rainfall events;
- Water levels and water storage volumes within the quarry pit(s) has remained relatively stable over the last 12 months;
- There are a number of long-term springs which have been identified across the study area. Generally, they are positioned in a relatively small elevation band, approximately a third of the way below the slope crest. Discharge from a number of these springs is being captured and used for stock water and as such it is important to maintain the dams. Anecdotally, discharge from the springs is relatively constant.



AECOM Note: Review of the regional geology and contour information (Figure 1) notes that the identified springs appear to be positioned around elevation 135 m to 165 m AHD which corresponds approximately to the basalt / granodiorite geological boundary; and

All masses identified by the EMP are understood to be stable.

6.0 Site Observations

The weather at the time of the inspection was rainy with the slopes being moist and vegetated with a good grass cover. The days preceding the site inspection experienced no rainfall and temperature over 20°C.

The slopes were observed to have relatively more vegetation than previous inspections (somewhat overgrown) which masked and hence challenged observation of some slope areas. Thistles were present on the site and can be observed in photographs in Attachment 1.

The primary objective of the landslip inspections was to determine whether there has been any significant change in the stability of the Toomuc Valley slopes adjacent to the guarry in the period since the previous inspection in January 2021. Any additional geotechnical observations are also to be documented.

In the 2013 inspection report, minor evidence of ground movement was observed in three areas identified as Mass04, Mass09 and Mass19 (Figure 2). The subsequent inspections observed that evidence of the original movement is still visible, however there were no indications that the areas had deteriorated further since the 2013 inspection.

During the previous inspection (January 2020), the following observations were made:

- Mass05 shows signs of additional movements with a localised small failure within an existing backscarp due to cattle traffic and circular slope failure within an existing backscarp that extent over about 15 m. Both failures are small in volume and, given that the location is isolated from any downhill infrastructure, is not considered to be a significant geological risk.
- The other masses show no sign of movements.
- The upstream shoulder of Mass 06 Dam crest has deteriorated due to cattle traffic and in some part, the width crest is locally reduced to a 1.2 - 1.5 m width compared to 2.5 - 3.0 m elsewhere. At the time of the inspection the water level was 900 mm below the crest and risk of overflow were low. Repairs of the crest and construction of a fence to prevent cattle traffic on the crest are recommended to mitigate any risk of Dam failure and prevent further degradation.
- Some minor animal burrowing was observed to have occurred in landslip scarps during the inspection period. These burrows introduce the risk of undercutting the slope and progressing crest retreat. At the time of inspection, the animal burrowing was observed to be at maximum 500mm deep into the slope (laterally) and was not expected to be of sufficient size to collapse the overlying material. However, to mitigate any potential future degradation of the slope, these areas are proposed to be filled and revegetated, where possible.

During the 2021 Inspection it was noted that:

- The masses show no new sign of movements.
- The upstream shoulder of Mass 06 Dam crest is not showing additional deterioration from what was observed in 2020 due to cattle traffic. In some part, the width crest is locally reduced to a 1.2 - 1.5 m width compared to 2.5 - 3.0 m elsewhere. Repairs of the crest and construction of a fence to prevent cattle traffic on the crest are recommended to mitigate any risk of Dam failure and prevent further degradation.

Table 1 summarises the visual observations made.

Table 1 Summary of Observations (12 January 2021)

Landslide Reference ID	2021 Visual Observation
Mass01	 Established vegetation consisting of dense grass, and small trees and shrubs. Whilst the slope surface is hummocky, this appears to be associated with historical major landslips and no evidence of recent or ongoing instability was observed.
Mass02	Ceneral Slope Stability of Mass02 Area Overall the area is well vegetated with dense grass cover and small to medium shrubs and trees throughout. Whilst the slope surface is hummocky, this appears to be associated with historical major landslips and no evidence of recent or ongoing instability was observed (exception being existing dam, as discussed below). Holcim representative indicated that there is no known slope movement in this area over the review period and in general the area is considered to have remained stable over the last 5 years. Two concrete tanks (20 m²) were observed on the downslope, with evident deterioration and removal of grass surrounding this area. Existing Dam (located midway up Mass02) refer Figures 1 and 2. Current water level was not visible due to overgrown vegetation. Evidence that overtoping has occurred (northern end) resulting in washout and scour of the downstream embankment face was noted in previous inspection (2019). The affected area was -5 m in width, 15 m in height. Apparently, the initial event occurred about 5 years ago. It is well vegetated now and difficult on sea to see the evidence of deterioration. The area is fully vegetated and fenced with tightly spaced tree planting. In previous inspection it was noted that the dam embankment crest has also been damaged by softening, due to water infiltration, and animal trafficking. Not visible during current inspection. There is a small intake structure (steel tank) with two small diameter poly pipes to collect dammed water and transfer to lower third of stope. Evidence suggests that these have insufficient capacity to capture water in periods of high-waterflow into the dam, leading to a high likelihood of further overtopping. The gloryhole spillway has been lowered by approximately 200mm (as informed by John Everitt) and a contingency overflow pipe has been added (Attachment 2) which works to prevent embankment overtopping. The gloryhole spillway has been lowered by approximately 200mm (as informed by John Everit
Mass03	 Overall the area is well vegetated with dense grass cover and small to medium shrubs and trees throughout. Whilst the slope surface is hummocky, this appears to be associated with historical major landslips and no evidence of recent or ongoing instability was observed. Holcim representative indicated that there is no known slope movement in this area over the review period and in general the area is considered to have remained stable over the last 8 years.



Landslide Reference ID	2021 Visual Observation
	General Slope Stability of Mass04 Area
	Overall the area is well vegetated with dense grass cover and small to medium shrubs and trees throughout.
	Whilst the slope surface is hummocky, this appears to be associated with historical major landslips and no evidence of recent or ongoing instability was observed.
	Holcim representative indicated that there is no known slope movement in this area over the review period and in general the area is considered to have remained stable over the last 7 years.
	Localised Small Circular Failure of Old Backscarp (refer Attachment 2)
	• During previous review period a small, shallow circular failure of an old backscarp from the larger historical landslide has occurred. Evidence suggest it has been triggered ~9 years ago. The slope behind the failure is relatively flat, appeared dry and is vegetated with grass and bushes. There is no evidence of tension cracks behind the failure.
Mass04	• The failure measures about 5 m in width and ~1.5 m in height. The slope below slump is damp, likely associated with a spring. Surface water was not able to be observed based on moist conditions from recent rainfall.
	• The circular failure is small in volume and, given that the location is isolated from any downhill infrastructure, is not considered to be a significant geological risk.
	Remedial Solution Treatments
	The following remedial options have been suggested during previous review period:
	 Construct a barricade to prevent animal access to the area to allow vegetation to establish Revegetate behind the failure / old backscarp with deep root (but small canopy) shrubs / bushes and grasses Revegetate on the slump surface with grasses Revegetate in the saturated area below the failure with wet tolerant species, ie swampy gums, river gum, boobiellas
	4. Revegetate in the saturated area below the failure with wet tolerant species, ie swampy guins, fiver guin, boobleilas
	Maintain regular documented inspections of the dam and if conditions deteriorate notify suitably qualified geotechnical engineer for further direction.
	Overall the area is well vegetated with dense grass cover throughout.
	Holcim representative indicated that there is no known slope movement in this area over the review period and in general the area is considered to have remained stable over the last 9 years.
	3. Minor historical circular failures were observed in four locations: these failures were observed to be associated with exposed (bare) scarps and a change in the natural topography locally downslope with remnant mobilised material. A natural drain has formed through this material to avoid the local high. It is recommended that the bare scarp areas are grassed to mitigate potential of further erosion.
	 The mobilised material is well vegetated. Observation of the exposed scarp suggests that the material is weakly structured, near-surface soil possibly associated with the Werribee Formation (Attachment 1 for geological map and Attachment 2 for photo of scarp).
N405	Localised Failure of Old Backscarps (see figure for Mass 5)
Mass05	• During the inspection a shallow circular failure of an old backscarp from the larger historical landslide has occurred. There is no evidence of tension cracks behind the failure. The failure measures about 15 m in width and ~1.5 m in height. The circular failure is small in volume and, given that the location is isolated from any downhill infrastructure, is not considered to be a significant geological risk.
	Remedial Solution Treatments
	The following remedial options are recommended:
	1. Revegetate behind the failure / old backscarp with deep root (but small canopy) shrubs / bushes and grasses
	Revegetate the scarp surface with grasses; and
	 Maintain regular documented inspections and if conditions deteriorate notify suitably qualified geotechnical engineer for further direction.
	It is deemed important to continue to monitor the vegetation of this scarp to ensure that washouts do not inhibit the progress.
Mass05 Dam	 Upstream drainage channel/ catchment from Mass05 is unobstructed. Embankments are vegetated. Eastern side is bare, with an observed retreating crest.
	A downstream spillway has formed naturally.
	Water was observed 800mm below the crest of the dam, with the crest material softened by cattle traffic. There is a low risk for this structure in terms of both likelihood and consequence
Mass06	 Overall the area is well vegetated with dense grass cover throughout. Holcim representative indicated that there is no known slope movement in this area over the review period and in general the area is considered to have remained stable over the last 8 years.



Landslide Reference ID	2021 Visual Observation
	This dam contains a comparatively large volume of water to other dams (surface area 45 m², total depth unknown). The water level was observed at 500mm below the crest.
	A natural overflow to east has been identified, which directs water to a dam on an adjacent property downstream.
	Risk to cattle adjacent to dam, where in some places a 1.5 - 2 m vertical difference was observed due to the retreating crest
	 The Mass 06 Dam crest is narrowing, predominantly due to fauna traffic on the upstream crest and in some part, the width crest is locally reduced to a 1.2 - 1.5 m width compared to 2.5 – 3.0 m elsewhere. Failure risk is considered low.
	 Continued uncontrolled discharged of water from an over full dam could result in erosion and scour of the dam wall and whilst the consequences of dam failure would be moderate as the asset is isolated from infrastructure such as dwellings, public roads etc. A visual assessment of the dam surface area and anticipated (albeit unknown) depth indicates that should water runout, this would saturate the ground however is not anticipated to detrimentally influence the downstream property. A full failure would result in rapid discharge of a not insignificant volume of water and mud which likely would severely damage vegetation and could trigger other remobilisation landslips further down slope. Another consequence would be loss of stock drinking water.
Mass06 Dam	 To maintain the integrity of the dam and prevent damage to the dam wall due to uncontrolled discharged and possible overtopping possible remedial solutions are suggested below.
	Remedial Solution Treatments
	The following remedial options have been suggested on the basis that, at this point, only small earthmoving plant is considered feasible to mobilise to the area:
	Construct a barricade to prevent animal access to the dam crest.
	 Reinstate the scoured dam crest with locally won clays (keyed in, placed and compacted in accordance with good dam construction practice.
	*Note: works should be carried out under the direction of an appropriately experienced and qualified dams or geotechnical engineer.
	Maintain regular documented inspections of the dam and if conditions deteriorate notify suitably qualified geotechnical engineer for further direction.
	Tree planting has been undertaken upslope.
M07	There is a minor scarp adjacent to the worn cattle track on the eastern side, suggested erosive driver being the cattle traffic but reiterating the poor structure of the soils.
Mass07	 Historical scarp has been vegetated with no exposed ground or evidence of movement. Overall the area is well vegetated with dense grass cover throughout.
	 Holcim representative indicated that there is no known slope movement in this area over the review period and in general the area is considered to have remained stable over the last 8 years
	Overall the area is well vegetated with dense grass cover throughout.
	There are some historical scarps up to 1m height. These demonstrate weak soil structure, with anticipated minor failures in rain events.
Mass08	The local area immediately below scarp is poorly to moderately vegetated. Bare ground was observed for approximately 500mm laterally at the toe of the scarp.
	Proposed Remedial Solution Treatments
	 Revegetate the scarp surface with grasses; and Maintain regular documented inspections and if conditions deteriorate notify suitably qualified geotechnical engineer for
	further direction.
	Overall the area is well vegetated with dense grass cover and small to medium shrubs and trees throughout.
Mass09	 Whilst the slope surface is hummocky, this appears to be associated with historical major landslips and no evidence of recent or ongoing instability was observed. Minor scarp erosion was observed but it is not anticipated to pose significant geotechnical risk.
Massoc	 Holcim representative indicated that there is no known slope movement in this area over the review period and in general the area is considered to have remained stable over the last 8 years.
	Overall the area is well vegetated with dense grass cover and medium shrubs and trees throughout.
	 Whilst the slope surface is hummocky, this appears to be associated with historical major landslips and no evidence of recent or ongoing instability was observed.
Mass10	 Holcim representative indicated that there is no known slope movement in this area over the review period and in general the area is considered to have remained stable over the last 8 years.
	Minor grass cover has been removed with bare earth exposed – surficial erosion only.
	Minor downstream surficial erosion.
	A drain was observed under road to the south of the mass. No blockage observed at entry/ exit.



Landslide Reference ID	2021 Visual Observation
Mass11	Overall the area is well vegetated with dense grass cover and shrub and tree planting program, on a tight grid, has been established (refer Attachment 2). The area is fenced.
	Whilst the slope surface is hummocky, this appears to be associated with historical major landslips and no evidence of recent or ongoing instability was observed.
	• The small area in the top north corner of the Mass previously observed to be bare of grass cover was observed to have vegetation growth albeit still comprising relatively less vegetation than surrounding areas. This area is coincident with a historical slump, as evidenced by a heaved mass in front of the area. At the area of the scarp of this slump, the slope remains bare and animal burrowing was observed to be undercutting the slope.
	Holcim representative indicated that there is no known slope movement in this area over the review period and in general the area is considered to have remained stable over the last 8 years.
	Proposed Remedial Solution Treatments
	 Fill/ remediate burrowing so that the undercutting risk is mitigated;
	Construct a barricade to prevent animal access to the area to allow vegetation to establish;
	3. Revegetate the scarp surface with grasses; and
	 Maintain regular documented inspections and if conditions deteriorate notify suitably qualified geotechnical engineer for further direction.
	Overall the area is well vegetated with dense grass cover and medium shrubs and trees throughout.
Mass12	 Whilst the slope surface is hummocky, this appears to be associated with historical major landslips and no evidence of recent or ongoing instability was observed.
	Holcim representative indicated that there is no known slope movement in this area over the review period and in general the area is considered to have remained stable over the last 8 years.
	Overall the area is well vegetated with dense grass cover and medium shrubs and trees throughout.
Mass13	Whilst the slope surface is hummocky, this appears to be associated with historical major landslips and no evidence of recent or ongoing instability was observed.
	Holcim representative indicated that there is no known slope movement in this area over the review period and in general the area is considered to have remained stable over the last 8 years.
	Pipe under road. No blockage observed at entry. The exit of the pipe was observed to have some silt and sediment build-up (anticipated to be as a result of recent rainfall), which is damming the pipe exit.
	• Minor scarp erosion approximately halfway between the access road and the dam was observed to have enlarged slightly during previous inspection but since has not deteriorated. It is noted that there is negligible immediate risk, however there may be value in revegetating this area to mitigate further erosion.
	Proposed Remedial Solution Treatments
	Revegetate the scarp surface with grasses; and
	Maintain regular documented inspections and if conditions deteriorate notify suitably qualified geotechnical engineer for further direction.



Landslide Reference ID	2021 Visual Observation
	Existing Dam
	Current water level observed to be 200mm below dam embankment crest.
	Dam embankment appears to be in good condition and where water level has exceeded embankment crest it discharges naturally at the northern end of the embankment. The point of discharge has been softened by animal traffic with minor desiccation cracking at crest.
	 Continued uncontrolled discharged of water from an over full dam could result in erosion and scour of the dam wall and whilst the consequences of dam failure would be moderate as the asset is isolated from infrastructure such as dwellings, public roads etc. A more detailed assessment should be considered as there is property potentially in line with the dam albeit some distance away. A visual assessment of the dam surface area and anticipated (albeit unknown) depth indicates that should water runout, this would saturate the ground however is not anticipated to detrimentally influence the downstream property. A full failure would result in rapid discharge of a not insignificant volume of water and mud which likely would severely damage vegetation and could trigger other remobilisation landslips further down slope. Another consequence would be loss of stock drinking water.
	• The natural slope at the back of the dam which has experienced a shallow surficial slump has the potential to continue moving and may result in causing an overtopping of the dam if this is to occur. The same mechanism was observed to be beginning to form on the northern side of the dam.
	The upstream embankment is steepening/ eroding. Many areas appear to fail locally and deposit material into the dam. The pressure of water does not visually appear great enough to destabilise downstream embankment. The primary risk would be degradation of embankment stability as a result of cattle/ ongoing erosion.
	To maintain the integrity of the dam and prevent damage to the dam wall due to uncontrolled discharged and possible overtopping possible remedial solutions are suggested below.
Mass13 Dam	Remedial Solution Treatments The following remedial options have been suggested on the basis that, at this point, only small earthmoving plant is considered feasible to mobilise to the area
	Construct a barricade to prevent animal access to the dam crest and northern area which appears to have been disturbed by stock.
	2. Lower the full supply level to be at least 0.5m below the dam crest and maintain as the full supply level, by construction of a rock lined emergency spillway chute with floor level at design full supply level. The most suitable location is likely towards the north where water appears to be naturally discharging. An engineered solution would ensure that the chute is aligned away from the dam wall (in natural material) so that if discharging water cannot work back and erode / scour the dam embankment). The chute would require rock lining and the outlet would have to be designed so water is dispersed in a manner that does not cause slope instability at or below the point of discharge. A small (say 8t) backhoe would be suitable for this task.
	A hydrological assessment should be undertaken in order to determine required pipe size / or chute size. 3. Remove / trim the failure cutting slope back to undisturbed ground and vegetate with deep-rooted grasses so the excavated surface is stabilised.
	4. Install a cut-off swale behind the cut batter on the upslope side of the dam to intercept any slope wash and direct it either around the dam or into the dam in a controlled manner.
	*Note: works should be carried out under the direction of an appropriately experienced and qualified dams or geotechnical engineer.
	Maintain regular documented inspections of the dam and if conditions deteriorate notify suitably qualified geotechnical engineer for further direction.
	 Overall the area is well vegetated with dense grass cover and medium shrubs and trees throughout. Whilst the slope surface is hummocky, this appears to be associated with historical major landslips and no evidence of recent or ongoing instability was observed.
Mass14	Holcim representative indicated that there is no known slope movement in this area over the review period and in general the area is considered to have remained stable over the last 8 years.
	Upstream of Mass 14 In 2020, upstream of Mass 14, between the pond and the Farm Dam, it was noted that the soil surface is very wet with water ponding. This is a possible indication that water is seeping from the Farm Dam. This area is not located within Holcim Land and was not inspected in 2021. The information should be conveyed to the land owner and a more detailed inspection should be carried out to understand the source of this ponding water and assess the integrity of the dam. This inspection should be carried out by an experienced and qualified dams or geotechnical engineer.
	 Overall the area is well vegetated with dense grass cover and medium shrubs and trees throughout. Whilst the slope surface is hummocky, this appears to be associated with historical major landslips and no evidence of recent or ongoing instability was observed.
Mass15	 Holcim representative indicated that there is no known slope movement in this area over the review period and in general the area is considered to have remained stable over the last 9 years.
	 Minor side-road scarps were observed, anticipated due to cattle traffic. Holcim representatives previously and anecdotally shared that there is a spring present under the large tree at the elevated east of this mass.
	 Access gained to site but noted that it is important to contact landowner prior to entering.
Maria	 Access gained to site but noted that it is important to contact landowner prior to entering. Heavy vegetation in the northern area, predominantly trees and shrubs. There is minor side slope erosion visible but anticipated to be related to traffic (both vehicles and cattle).
Mass16	 A minor farm dam was observed approximately halfway up the mass. The vegetation on the dam bank has decreased, anticipated to be as a result of fauna traffic. The water level was observed 500 mm from crest of the dam with minor cattle tracks observed on the crest.
	Area is well vegetated with dense grass cover.
Mass17	Whilst the slope surface is hummocky, this appears to be associated with historical major landslips and no evidence of recent or ongoing instability was observed.
	Holcim representative indicated that there is no known slope movement in this area over the review period and in general the area is considered to have remained stable over the last 9 years.



Landslide Reference ID	2021 Visual Observation
Mass18	 Overall the area is well vegetated with dense grass cover and medium shrubs and trees throughout. Whilst the slope surface is hummocky, this appears to be associated with historical major landslips and no evidence of recent or ongoing instability was observed. Holcim representative indicated that there is no known slope movement in this area over the review period and in general the
Mass19 Mass20	 area is considered to have remained stable over the last 9 years. Holcim, has informed us that Spring was frequently overtopping and a pipe was added to convey water downstream of the spring and prevent overtopping. Since the installation of the pipe no overflow has been observed.
Other Areas Visited	
	• The crest of the backscarp was observed to be relatively fresh (recently eroded), and suggests retreating of the crest is occurring. At time of the 2019 inspection, this retreat was anticipated to be <100mm laterally.
	Presence of dense vegetation did not allow us to observe the downstream slope of the backscarp.
Back scarp of	The downslope area of the backscarp is well vegetated with grasses and trees.
Large Historical Landslide comprising	• Slope erosion was observed on adjacent slopes, in particular around larger gum trees but is anticipated to be historical and of no significant geotechnical risk.
Masses 1, 2, 3, 9	Proposed Remedial Solution Treatments
and 17	 Construct a barricade to prevent animal access to the area to allow vegetation to establish;
	2. Revegetate behind the failure / old backscarp with deep root (but small canopy) shrubs / bushes and grasses; and
	Maintain regular documented inspections and if conditions deteriorate notify suitably qualified geotechnical engineer for further direction.



7.0 Conclusions and Recommendations

The project area contains numerous historic landslips that possibly predate the construction of the quarry and occur naturally due to the prevailing conditions relating to the geological setting, slope profile and orientation, and meteorological events.

Typically, the landslips observed in the project area present themselves as small remobilisations of old larger landslides. The remobilisation landslips tend to be minor earthflow / earth slide events and debris flows which typically can be triggered by periods of increased rainfall.

No formal risk assessment has been undertaken to date to assess the likelihood and consequence of potential failure or travel distances of deposited material. While it is noted that, no properties are currently present in the direct line of travel, there is the possibility of property and asset damage should significant movements occur. Whilst the location and size of the masses identified in the EMP by themselves are unlikely to pose a threat to infrastructure downslope ongoing vigilance, monitoring and revegetation should be undertaken to guard against possible reactivation of larger historic landslides. Areas suggested for further revegetation are described in Table 1.

The observations made during the 2021 landslip inspection suggest that:

- No sign of new areas of instability were identified on the Masses located within slopes surrounding the quarry.
- Mass06 Dam Crest has deteriorated due to cattle traffic and in some section, the crest is locally reduced to a 1.2 - 1.5 m width compared to 2.5 – 3.0 m elsewhere.
- Significant seepage has been noted at the toe of the Dam located upstream of Mass 14. This
 dam is not within Holcim Land.

Based on the observations, the following specific recommendations are suggested:

- 1. Fill animal burrowing holes and revegetate scarps at Mass11;
- 2. Revegetation of scarp surfaces with grasses proposed at Mass05, Mass08 and Mass13; and
- 3. Remedial treatments previous proposed for Mass 02, Mass04 and Mass13 Dam remain, as this has not yet been undertaken. These are aimed at establishing a permanent freeboard and reinstating the dam embankment. Whilst the dams are typically located remotely to existing downslope infrastructure, should failure occur, the potential for downslope damage exists. In the case of the dam at Mass13, more detailed assessment of runout paths should be undertaken to assess the risk, if any, to infrastructure.
- 4. Remedial treatment of Mass06 Dam with reinstatement of the dam crest and construction of a barricade to prevent animal access to the dam crest.
- 5. Holcim should notify the landowner of the dam located upstream of Mass 14 of the important seepage observed and recommend the dam be inspected by an experienced and qualified dams or geotechnical engineer.

Based on the observations, the following general recommendations are suggested:

- Maintain existing regular visual inspection procedures by site personnel (i.e. maintain the
 approximately weekly to fortnightly inspections of each area as part of general operations, with
 more frequent visits to locations with identified issues). If indications of slope instability are
 identified, notify a suitably experienced and qualified geotechnical engineer / engineering
 geologist for further assessment;
- Continue efforts to revegetate the slopes with deep rooted species;
- Continue efforts to manage surface water runoff from the natural springs; and
- Continue to undertake annual inspections during spring and potentially following extended periods of prolonged, intense rainfall should it occur during the review period.

In addition to the landslip monitoring and revegetation recommendations discussed above, the site investigation observed six farms dams exhibiting varying levels of degradation, namely: Small farm



dam within Mass02; moderately sized farm dam to southwest of Mass05; larger farm dam on southern side of Mass06; larger farm dam on southern side of Mass13; and small farm dam to south of Mass16.

If there are any questions, comments, or queries on any of the content within this letter report, please do not hesitate to contact the undersigned.

Yours faithfully

Geraldine Cosset Principal Engineer - Dam

GCosset

geraldine.cosset@aecom.com

Mobile: +61 491751331

Team Leader - Ground Engineering & **Tunnelling QNT** chris.huddy@aecom.com

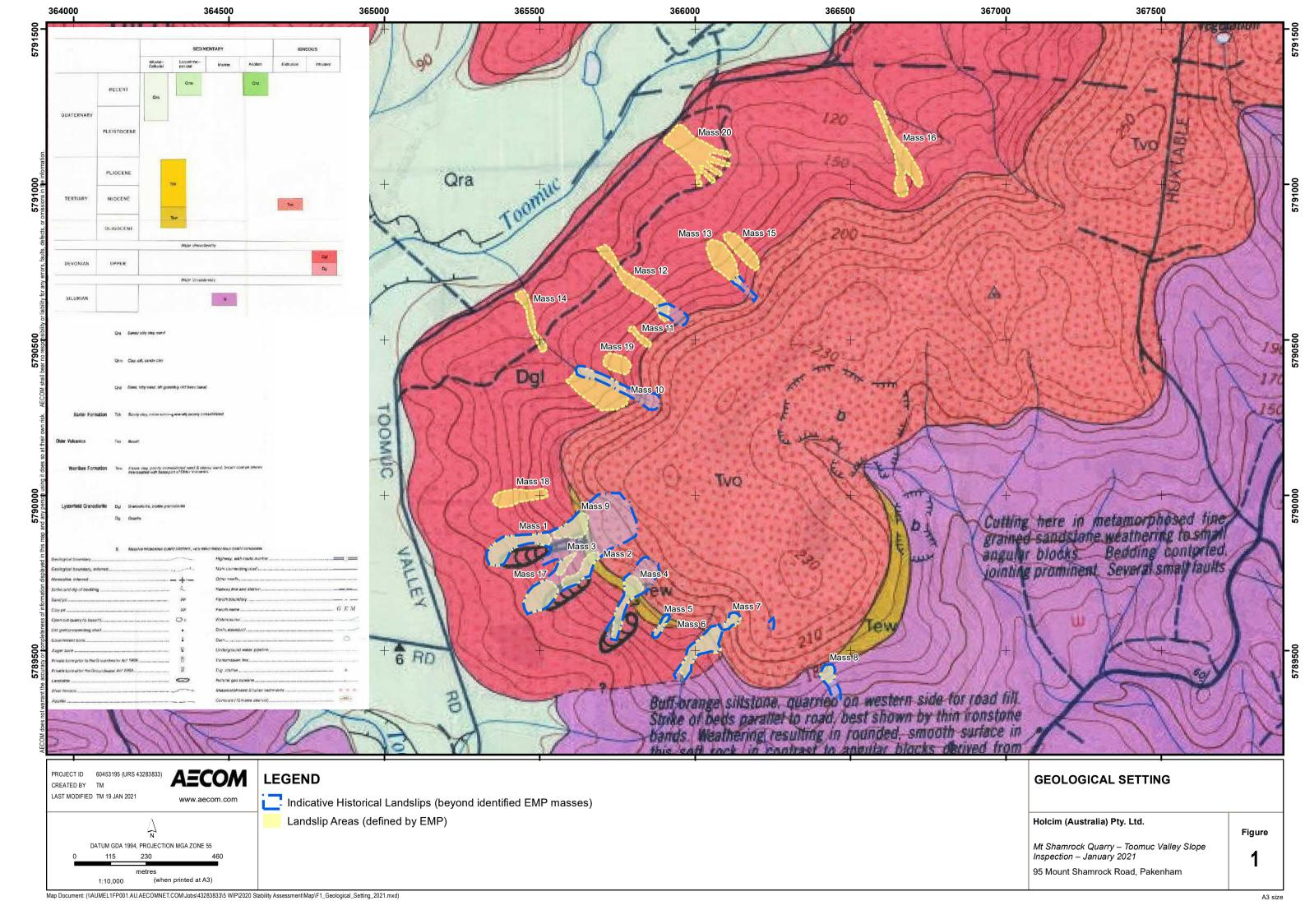
Mobile: +61 427 246 958

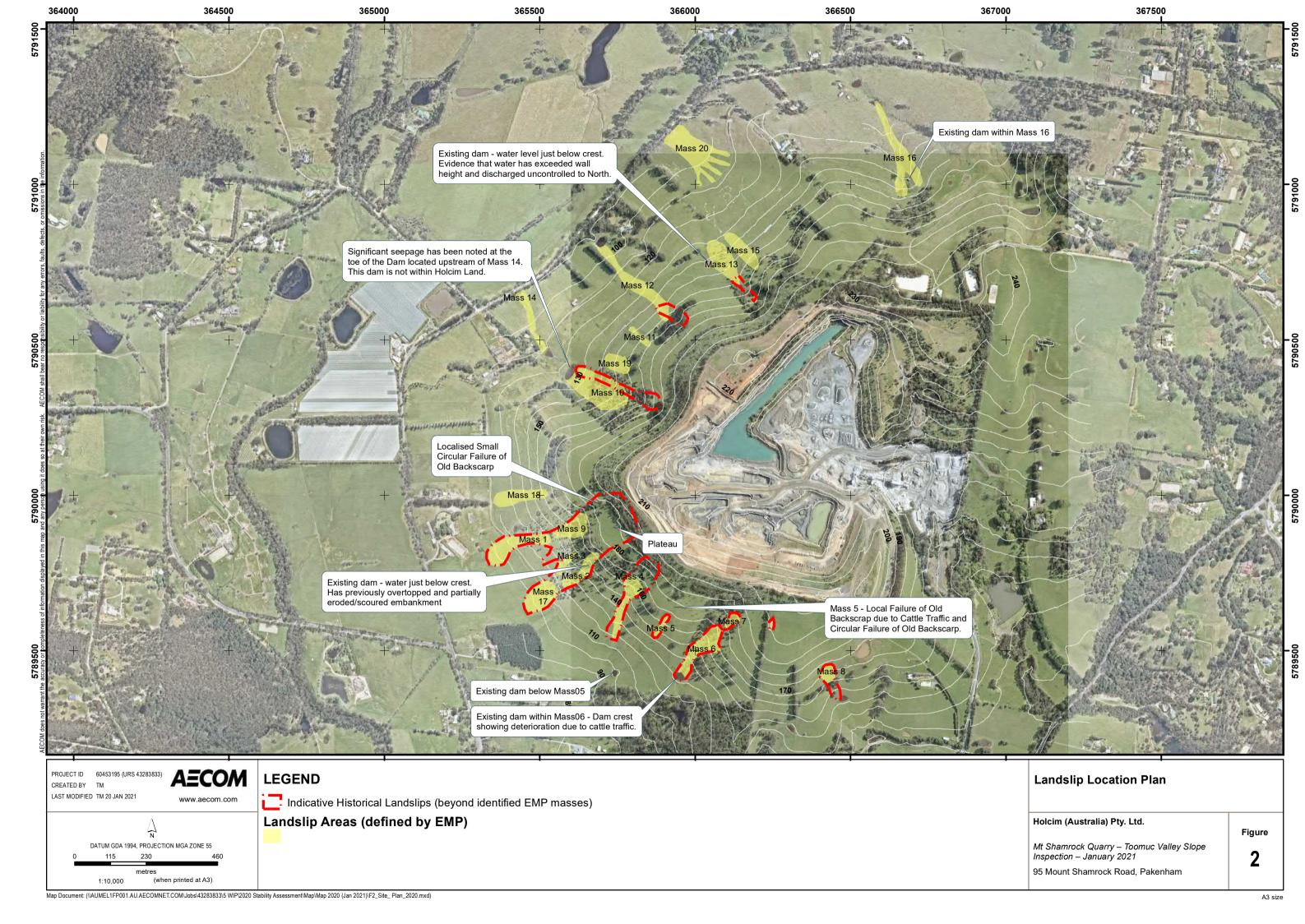
Attachments

Attachment 1- Figures Attachment 2- Site Photos



Attachment 1 Figures





Site Photographs Attachment 2












Mass05 Circular Failure of an Existing Old Backscrap



Mass05 Dam






Mass06 Dam



















Mass13 Dam







Upstream of Mass 14 (photo of 2020)















Mass17















Back scarp of Large Historical Landslide comprising Masses 1, 2, 3, 9 and 17 (photos of 2019 and 2021)



