

AECOM Australia Pty Ltd Level 10, Tower Two 727 Collins Street Melbourne VIC 3008 Australia www.aecom.com +61 3 9653 1234 tel +61 3 9654 7117 fax ABN 20 093 846 925

27 January 2021

Matt Dodd Quarry Manager- Pakenham Holcim (Australia) Pty Ltd 95 Mount Shamrock Road, Pakenham Dear Matt

2020 Groundwater and Spring Review, Pakenham Quarry

1.0 Introduction

AECOM Services Pty Ltd (AECOM) was engaged by Holcim (Australia) Pty Ltd (Holcim) to conduct annual monitoring and review of groundwater levels and spring flow/quality at the Mt Shamrock Quarry (WA174) in Pakenham, Victoria (the site) (see **Attachment 1- Figure 1**).

This (2020) review aims to meet selected requirements of the Mt Shamrock Quarry Environmental Management Plan (Holcim, 2015)¹ (EMP).

Groundwater monitoring locations included on Appendix 11- Figure 1 in the EMP were replaced in October 2014 to cater for changing pit extent and areas inundated with water, and a revised groundwater monitoring network now exists to replace bores lost (refer to **Attachment 1- Figure 2** for current groundwater monitoring bore locations).

The objective of the groundwater monitoring and assessment detailed in Section 2.4.3 of the EMP is:

- To ensure that water discharged from the Quarry does not affect the beneficial uses of the receiving waters; and
- To assess any long-term trends in groundwater levels.

To meet these objectives, the EMP includes the following requirements;

- Water level gauging will be conducted quarterly, and an annual evaluation undertaken, to determine how the groundwater levels respond to the following:
 - Seasonal rainfall changes;
 - Extension of the quarry;
 - Revegetation to parts of the plateau surface; and
 - Progressive rehabilitation of quarry.
- Properties surrounding the quarry will be regularly assessed to confirm that the assessed beneficial uses of groundwater (in accordance with SEPP (Waters)) on the properties is supported by actual practices; and
- Visual inspections of springs as per Section 2.5.4 of the EMP.

2.0 Scope

The scope of works undertaken to meet the requirements of the EMP was the following:

- Quarterly gauging of standing water levels (SWLs) of six groundwater bores, between March 2020 and December 2020. Results of the gauging have also been provided to Holcim post every gauging event;
- Biannual assessment of 10 springs or seepages, including;

¹ Pakenham Quarry Environmental Management Plan, version 3: August 2015. prepared by Holcim (Australia) Pty Ltd



- site walkover to visually assess the condition of each spring;
- Collection of supporting photographs at each spring location;
- Collection of field parameters electrical conductivity (EC µS/cm), pH, temperature (°C), redox potential (Eh - mV) and dissolved oxygen (DO - mg/L) at each spring location; and
- Provision of this report including an assessment of how groundwater levels respond to the following;
 - Seasonal rainfall changes;
 - Extension of the quarry, revegetation to parts of the plateau surface and progressive rehabilitation of the quarry (through reviewing provided plans indicating any quarterly changes in the extent of the quarry, revegetation and rehabilitation of the quarry completed at the time of groundwater level monitoring);
 - Comparison of current EC data against historical data collected from previous spring monitoring events, which date back to February 2001; and
 - Review of historical data and discussion of results with respect to potential impacts on beneficial uses.

3.0 **Background**

The site is located on Mt Shamrock Rd, approximately 5km north of the Pakenham township and 65km south-east of the Melbourne CBD. The surrounding land is predominantly used for agricultural purposes.

Topographically, the Site is located at the southern end of an elevated, basalt plateau, which is aligned in an approximate north-south orientation.

Toomuc Valley Road and Toomuc Creek run along the western edge of the plateau, while Pakenham Road is aligned to the south and east of the site.

The site sits at the southern end of a basalt ridgeline (Older Volcanics) which forms one continuous unconfined fracture rock aquifer along the 4 km ridgeline. The basalt overlies Palaeozoic basement, with a thin veneer of unconsolidated Werribee Formation sediments between in some locations. The basalt aquifer is limited in lateral extent by the nature of the valley fill basalt flow.

4.0 **Monitoring Networks**

4.1 **Groundwater Bore Network**

Six groundwater monitoring bores (MB01, MB02, MB04, MB03 and MB05 and MB06); formed the original groundwater monitoring bore network for the site, installed in 2001. These bores were drilled at four locations around and within the quarry to provide spatial coverage across the site. At two locations, two bores were constructed into different formations (Older Volcanics & Werribee Formation) to allow for groundwater comparison between the aquifer units.

As documented in previous annual reviews (refer to AECOM, 2020² for full details of bore replacements overtime) a number of bores have been damaged or lost over time with pit development or inundation. All the bores have been replaced, with bores replaced as close as practicable to former bores in consideration of the constraints of the ongoing stripping campaigns and extraction.

Of the current bore monitoring network, bores MB01 and MB06, installed respectively to the south within the Werribee Formation and to the north within the Older Volcanics, have been operational since the commencement of the monitoring program and therefore there is a consistent set of groundwater levels immediately adjacent to the pit which have been monitored prior to the last approved pit expansion in 2005.

The bore network (including both the existing operational network, and the former bores) is presented on Attachment 1- Figure 2 and Table 1 (Attachment 2) summarises the bore locations, screened interval and aquifer.

² AECOM, 2020. 2019 Groundwater and Spring Review, Pakenham Quarry, Letter prepared for Holcim (Australia) Pty Ltd



4.2 Springs

Ten springs⁴ surrounding the site have been identified in the groundwater investigations (URS. 2005) to support the Environmental Effects Statement for the pit expansion. In the 2005 assessment (URS, 2005), the conceptual site model shows that the quarry is targeting older Volcanics, whilst the springs are interpreted as being the result of outcropping saturated Werribee Formation sediments (comprising silts, clays and sands) which allow groundwater to discharge to the surface, after rainfall recharge through the overlying basalts. It was concluded by URS (2005) that springs SP1 to SP5 may be impacted by future dewatering activities, however all the springs were located on quarry property and none of them contribute to the flow or health of the surface water systems in which they are located. In the 2006 Ministers Assessment for the EES, it was stated that the impacts to springs and surface water quality were not significant subject to the implementation of management measures (EMP).

All ten springs form part the site monitoring as required by the EMP to assess changes to the springs over quarry development.

During the 2014 survey two of the mapped springs (SP09 & SP10) were not considered to be discrete groundwater discharge points due to significant surface water and seepage influences and/or changes in topography and infrastructure at the site (including fire track access construction), however monitoring at these locations has continued based on nomination within EMP and potential seeps have been identified in SP09 area post 2014. The locations of all mapped seepages/ springs are presented in **Attachment 1-Figure 3**.

5.0 Assessment of beneficial uses

The State Environmental Protection Policy (SEPP) (Waters) (2018) sets the regulatory framework for the assessment and management of surface water and groundwater. The SEPP (Waters) is a revision of the SEPP (Waters of Victoria) (2003) which was referenced the site EMP.

The aim of the SEPP (Waters) is to maintain surface water quality sufficient to protect existing and potential beneficial uses of surface waters throughout Victoria.

The SEPP (Waters) and its schedules define the surface waters at the site as belonging to the *Rivers and Streams: Central foothills and coastal plains* segment.

The beneficial use of groundwater, in Victoria, is defined by the salinity of the water. Table 1 summarises the Protected Beneficial Use segments, defined by a waters' salinity, as set out by the SEPP (Waters):

Table 1 SEPP (Waters) - Protected Beneficial Uses of the Segments

		Segmer	ts (mg/L	TDS)				
Beneficial Use	Beneficial Use			B (1,201- 3,100)	C (3,101- 5,400)	D (5,400 - 7,100)	E (7,101- 10,000)	F (> 10,001)
Water dependent ecosystems and species								
Potable water	Desirable							
supply	Acceptable							
Potable mineral	water supply							
Agriculture and i (irrigation)	irrigation							
Agriculture and i watering)								
Industrial and co								
Water-based rec	creation (primary on)							

⁴ A spring is defined as a groundwater discharge or "exit" point



	Segmen	nts (mg/L	TDS)				
Beneficial Use	A1 (0-600)	A2 (601- 1,200)	B (1,201- 3,100)	C (3,101- 5,400)	D (5,400 - 7,100)	E (7,101- 10,000)	F (> 10,001)
Traditional Owner cultural values							
Cultural and spiritual values							
Buildings and structures							
Geothermal properties							

Historical observations of salinity at the springs show a range from 149 to 2,808 mg/L as TDS (see Attachment 3 - Table 3). Spring salinity is considered to be a combination of runoff, interflow and groundwater discharge, thus groundwater salinity is likely diluted in these measurements.

A groundwater resource report, generated from Victorian Department of Environment, Land, Water and Planning notes the guarry lies within the Westernport groundwater catchment. Water table salinity is noted to range from 1,001 – 3,500 mg/L (TDS). Groundwater bore development records, associated with drilling of groundwater monitoring bores at the quarry report groundwater salinity to range between 1,140 and 2,318 mg/L (see Attachment 2 - Table 5), which is consistent with the groundwater resource report.

This assessment indicates the groundwater quality at the Site can be classified as 'Segment B'. Given the current local activities in the area, consideration of the beneficial use of groundwater and the level of protection has been provided:

- Water dependent ecosystems and species: Groundwater is known to feed a number of nearby springs in the area (as discussed in Section 4.2), which feed nearby surface water body Kennedy Creek (freshwater aquatic ecosystem). Protection of the ecosystems of the nearby surface water body and local springs are considered a relevant beneficial use.
- Potable mineral water supply: No known mineral water supply use occurs in the vicinity of the quarry and this use is not considered relevant as part of this assessment.
- Agriculture and irrigation (irrigation): Agricultural farming is known to occur at a number of properties in the area, water from the springs are used as a water supply for irrigation, this beneficial use is considered relevant as part of this assessment.
- Agriculture and irrigation (stock watering): Stock and domestic bores are registered in the area and stock grazing is known to occur at a number of properties in the area, water from springs are used as a source of water for stock, and this beneficial use is considered relevant as part of this assessment.
- Industrial and commercial: There are no industrial zones in the immediate vicinity of the Site. As such, this beneficial use is not considered relevant for this assessment.
- Water-based recreation (primary contact recreation): The downstream receiving water body, Kennedy Creek, is not expected to support primary contract recreation activities due to the size of the water body. However, based on a review of registered groundwater users on the Water Management Information System (WMIS) maintained by DELWP indicates stock and domestic bores are registered within 2km of the quarry. Therefore, these bores could be used to fill dams or pools for swimming. Therefore, this beneficial use has been considered.
- Traditional Owner cultural values: This beneficial use relates to cultural and spiritual values held by communities such as baptisms, water-based festivals and cultural celebrations. There are no objectives specified in SEPP (Waters). In the absence of site-specific criteria, the objectives for water dependent ecosystems and species to be protective of the beneficial use of surface water have been considered.



- Cultural and spiritual values: This beneficial use relates to the cultural values of Traditional Owners, which may include traditional aquaculture, fishing, harvesting, cultivation of freshwater and marine foods, fish, grasses, medicines and filtration of water holes. There are no objectives specified in SEPP (Waters). In the absence of site-specific criteria, the objectives for other beneficial uses of surface water to be protective of this beneficial use for surface water in the vicinity of the site, and the objectives for water dependent ecosystems and species to be protective of the beneficial use at the point of groundwater discharge to surface water have been considered.
- Buildings and structures: Current land use around the site is agricultural and rural residential. Buildings associated are not expected to have deep footings; this beneficial use is not considered relevant at this time.
- Geothermal properties: No known geothermal uses exist in the vicinity of the quarry and this beneficial use is not considered relevant as part of this assessment.

As per the water management flow chart within the EMP, all water collected in the guarry pits is contained and reused on-site or discharged via a v-notch to surface water under licence from EPA. As stated in Section 3.3.6 of the statement from the Minister of Planning on the 2006 Environmental Effects Statement for the quarry expansion, the quarry operations were not expected to impact on groundwater and surface water systems, however groundwater inflows into the pit and the water system may increase the total dissolved solids (TDS) within the water system.

As part of this review, the available water quality (based on field EC collected from the springs) has been reviewed against the water quality guideline criteria for TDS as summarised in Table 2 below.

Table 2 Adopted groundwater beneficial use guidelines

Beneficial use	Adopted guideline
Water dependent ecosystems and species that are:	Rivers and streams: Central foothills and coastal plains (slightly to moderately modified)
Stock Watering	Criteria for Livestock Water Supply: ANZECC (2000) Australian Water Quality Guidelines for Fresh and Marine Water Quality.
Agriculture, Parks and Gardens	Criteria for Irrigation Water Supply: ANZECC (2000) Australian Water Quality Guidelines for Fresh and Marine Water Quality.

Summary of groundwater beneficial use guideline criteria 5.1

The adopted Groundwater Screening Criteria (GSC) are summarised below in Table 3.

Groundwater Screening Criteria Table 3

Analyte	Maintenance Of Freshwater Ecosystems (90% Protection)	Irrigation	Stock Watering
Salinity (mg/L TDS)	200	Specific to crop species*	4,000#

[#] Livestock watering considers horses, dairy cattle and sheep. Adopted criteria considers loss of production and a decline in animal conditional and health.

^{*}ANZECC (2000) presents a range of acceptable water salinities for variation crops with regard to Average root zone salinity thresholds. It is expected that farming crop choice in area would consider the available water salinity (among other climatic factors) and as such the assessment of groundwater as a supply for irrigation should consider more any changing trends in water salinity.



6.0 **Results and Discussion**

6.1 **Groundwater Monitoring**

Quarterly groundwater level gauging from the bore network was undertaken by AECOM during 2020.

The historic data set of groundwater elevations for the bore network is presented as Attachment 2- Table 2. For simplicity, bores and replacement bores have been plotted as one monitoring location to produce time series hydrographs (Attachment 3- Chart 1). Limitations have been noted with the relative level data over time as a number of bores have been replaced overtime, and in selected events the elevation of the top of casing has been inferred. These limitations are noted on Attachment 2- Table 2.

Overall, despite the replacement and relocation of some of the bores, the relative changes in water levels between monitoring events can still be inferred.

6.1.1 Results

The groundwater levels throughout 2020 have remained within historic water levels. All bores have showed slight increases in water elevation between December 2019 and December 2020 gauging. Groundwater levels in MB06, screened within the Older Volcanics formation, reported a slight increase in water levels between September 2020 and October 2020, which coincided with a large increase in monthly rainfall volumes and AMRR.

Relative elevations between pairs of bores installed in the Werribee Formation and the Older Volcanics aguifer (i.e. MB03 and MB05; MB02 and MB04) have had similar groundwater elevations and similar patterns of fluctuating water levels over the monitoring period.

6.1.2 Response to rainfall totals

Rainfall data obtained from the nearest meteorological station with a complete rainfall dataset over the total monitoring period (Dandenong Station number 86224 - refer to Attachment 2- Table 3) has recorded data from 1961 and 2020, with the following key points:

- Overall average annual rainfall is approximately 715 mm/ year⁵.
- Since 2001, when groundwater monitoring commenced, rainfall has ranged between 587 mm (2008) and 1,108 mm (2011).
- In 2020 to December, rainfall significantly exceeded the current annual average, with 1067 mm recorded compared with an average of 715 mm. The reported 2020 rainfall was slightly less that the maximum annual rainfall reported in 2011.

Historically rainfall totals were below average between 2002 and 2008 and increasing between 2010 and 2012 (consistent with regional observations). From 2013 to present the annual rainfall has generally fluctuated both above and below the long-term average. However, annual rainfall for 2020 has been significantly above the long-term average, with a relatively wet winter and spring reported.

Attachment 3- Chart 2 presents groundwater level data versus monthly rainfall totals. Chart 3 presents groundwater level data versus Accumulative Monthly Residual Rainfall (AMRR). The plots indicate the following key points:

- Overall there is a good correlation between rainfall totals and groundwater levels, particularly prior to
- The monitoring bores appear to respond to rainfall trends, with a marked increase in groundwater levels between 2010 and 2011 at the break of drought. Between June 2011 and February 2012, when the pit was submerged, monitored bores (MB01 and MB06) outside of the pit remained stable throughout a continued upward AMRR trend. Since December 2019, a sharp upward trend in AMRR corresponded with an increase in groundwater levels in MB06. However, the response observed in MB01 and MB04 was similar to other monitoring bores at the site with similar trends observed;

⁵ Excludes December 2020 data which had not been reported by BOM at the time of report preparation.



- The strongest correlation is in the basalt bores outside the pit, which is believed to reflect the aquifer's better connection to rainfall infiltration. This response was only observed in MB06 in 2020;
- Bores screened in the aguifer directly beneath the basalt (Werribee Formation) respond at comparable times and trends, suggesting hydraulic connection; and
- The increase in groundwater levels observed in between December 2019 and December 2020 is considered to be in response to an upward trend in AMRR since December 2019.

6.1.3 Response to quarry extensions

The following summarises the stripping/extraction campaigns that have taken place since the expansion of the quarry in 2005:

- 2009:
 - An excavation of approximately 50m² to the south west corner (towards MB03 and MB05);
 - An excavation of approximately 100m² to the north (towards MB06);
 - Vegetation and surface material removal of approximately 200m² to the south (west of MB01);
 - Vegetation and surface material removal of approximately 200m² to the south (east of MB01).
- 2012 Extension of the western area of the quarry. Material from here was being placed in the northern extent of the quarry.
- 2015 Further excavation of the southwestern quarry area.
- 2016 Further excavation of the southwestern quarry area.
- 2017 Continued excavation of the guarry in the south-west portion of the site.
- 2018 Continued excavation in the southwestern area of the guarry.
- 2019 Removal of overburden in the western portion of quarry
- 2020 Continued stripping and excavation in the western portion of the site area (highlighted in Attachment 5)

The stripping of the surface materials (overburden) as part of guarrying is potentially increasing rainfall infiltration when more permeable fresh basalt is exposed to surface. This increased infiltration potential and in combination with relatively high rainfall is believed to a key reason for the increase in groundwater levels throughout 2010 and 2011, most notably in MB03 (6.4 m increase) and MB05 (9.3 m increase), as reported in previous reviews, before levels decreased in 2014. This is considered to also be a key reason for the response of MB06 (3.18 m increase) between December 2019 and December 2020.

6.1.4 Response to revegetation across plateau surface

Holcim continued rehabilitation works at the quarry in 2020. Previous revegetation efforts in the south east of the quarry were supported with dead vegetation replaced . Progressive infill planting rehabilitation works were completed to the west of the guarry in 2020 (highlighted in green in the aerial photograph in Attachment 5).

There continues to be no observable trend in levels that can be attributed to revegetation. Revegetation areas are relatively minor in comparison to the overall quarry footprint and any change in infiltration from an increase in evapotranspiration is likely to be minor at this time.

6.1.5 Response to progressive rehabilitation of the quarry

In previous years overburden from the guarry has been placed in the south east of the site. This area has now been extensively revegetated and is undergoing rehabilitation. Through 2018 overburden was placed in the smaller pit to the north east which formerly contained a pond. As of 2018 this pit and the former pond appear to have been infilled (See aerial photograph in Attachment 5).

In 2020, backfilling and topsoil placement was completed in the southern portion of the site along the southern boundary of the guarry pit, with revegetation works scheduled to be completed.



The former pit is located approximately equidistant from bores MB02C, MB04C and MB06. Each bore is approximately 200m from the former pit. No trend or influence due to the filling in of the pit is yet apparent in the gauging data.

Overburden placement as part of the rehabilitation works will likely decrease infiltration and recharge and the shaping of the overburden will likely re-direct runoff. Although rehabilitated areas are comparably minor in relation to the overall quarry footprint, as rehabilitation continues the effect may become more apparent.

Spring Survey

Historically ten seeps were identified as being groundwater fed springs. One spring survey was conducted on 6 November 2020 during this review period. A spring survey could not be completed during planned event on 14 August 2020 due to recent high rainfall and wet site conditions preventing the accurate assessment of springs. Therefore only one survey could be completed in the drier months. This is not considered to have impacted data interpretation given the wet conditions mask the potential seeps.

Photographs taken for each location during the survey are presented in Attachment 4.

Results of the spring survey completed in on 6 November 2020 are summarised in **Table 4** below. Historical spring parameters are presented in Table 4-Attachment 2 and a chart of measured EC over time is presented as Chart 4- Attachment 3.

Rainfall vs the measured EC is also plotted as Chart 5- Attachment 3. We note that when comparing the historical salinity measurements collected at the springs, rainfall can influence the measured EC as some events have been collected in higher rainfall months and saturated ground conditions may dilute the groundwater and therefore reduce the measured salinity.

Table 4 2020 Spring Survey Results

SPRING ID	EC (µS/cm)- November 2020	OBSERVATIONS- November 2020
SP01	814	Thick vegetation. Flowing water in bin.
SP02	2143	Thick grass. Standing water within grass.
SP03	697	Thick grass. Standing water, seeping down slope.
SP04	Dry	Thick vegetation.
SP05	Dry	Tall vegetation. No damp ground observed.
SP06	386	Standing water. Livestock pugging evident.
SP07	Not Identified	No damp ground observed, unable to positively locate.
SP08	655	Standing water in pond. Low flow down slope approximately 0.1 – 0.2 L/s.
SP09	556	Wetland. Reeds and other vegetation healthy. Standing water
SP10	Dry	Damp seep in embankment.

Further spring observations from the November 2020 survey are discussed below:

SP01

SP01 located to the west of the quarry site, provides irrigation and stock water to a number of properties in the local area. In December 2019 the area was observed to be boggy and vegetation in good health.

The spring water EC (1,200 µS/cm) was within the range of EC values reported in previous surveys.

SP02

SP02 located to the west of the quarry, was observed to be a small dam fed by groundwater and surface water runoff from a relatively steep slope above. The area was fenced, with no flow measured.



The dam exhibits instability on the downslope face. It was previously understood that under heavy rainfall, the pond overtops resulting in erosion and instability on the face of the dam. The spring was noted to have the potential to break free of the wall constructed at the location to reduce flow down the slope. A tank is apparently planned to be constructed downgradient from which water is fed to, to reduce stress on the wall. This has not yet been constructed.

In November 2020 the spring was noted to be a have standing water with a large amount of overgrown grass. Water was not visible from a distance but when examined closely clear standing water was visible within grass. Although no flow was observed, troughs and tanks in the area were full.

The water EC (2,143 µS/cm) was within the historical range of EC values reported at SP02, with EC continuously higher at SP02 than other spring locations.

SP03

Vegetation in November 2020 was very healthy and the surrounding area boggy. Water was observed to be seeping down the slope.

Measured EC (697 µS/cm) values were within those historically reported (540-1,022 µS/cm). Following an observed spike in EC in 2016 values have stabilised at a lower level since then.

SP04

SP04 located to the north west of the quarry was noted to be overgrown in places. A small depression was observed down topographic gradient of the spring line and slope. The area has been fenced off, preventing

In November 2020 a damp seep in thick vegetation was noted. No standing or flowing water was present and water quality measurements could not be collected. Vegetation was thicker and greener than the surrounding area.

SP05

In November 2020 the spring was observed to be dry, as it has been since 2009, and water quality measurements could not be collected. Vegetation was taller and thicker than the immediately surrounding area.

SP06

Spring water at SP06 accumulates in a collection pond accessible to livestock, with cattle prints observed. Pool at spring was noted to be stagnant and very boggy. The pool is approximately 15-20m² and up to 0.5m deep. EC was measured as 386 µS/cm, within the historical range.

SP07

SP07 located to the north of the guarry has a lower elevation than the other mapped springs. Discharge is towards the bottom of a significant and moderately steep drainage line, indicating that surface water runoff could be a partial contributor to the water logging of the ground surface. This location has been intermittently dry or had very little flow in some of the previous events.

No spring or damp seep could be identified at SP07 in November 2020.

SP08

Spring is a wetland with a lot of reeds. EC was measured at 655 µS/cm, within the historic range but the EC at this spring shows high variability since observations began in 2001. A low amount of flow was observed down the slope from the wetland.

SP09

An access road was constructed in the vicinity of SP09 in 2014 and the access road includes a culvert installed underneath that diverts water away from the quarry. The topography of the area was noted to be slightly altered during the construction.

A pond of water was observed down gradient of the former SP09 location that is most likely a combination of seepage and surface water run-off, and is unlikely to have a significant groundwater contribution at the location observed.



In November 2020 the wetland was observed to have standing water and vegetation was thick and healthy. EC was measured as 556 μ S/cm, within the historic range.

Similar to SP09, the monitoring point, SP10, was noted to be changed by the previous construction of an access road and culvert.

Monitoring has continued and the area has been recorded as dry since 2014, including in the recent November 2020 monitoring event when only a damp seep in the exposed embankment was observed.

6.2.1 Spring changes in comparison to rainfall totals and quarry development

The spring EC measurements have been plotted against the rainfall data (refer to Table 3-Attachment 2). Rainfall in 2020 is slightly less than the maximum reported rainfall since monitoring commenced in 2001. As rainfall, in part is expected to influence the observations at the spring sites, in 2020 EC measurements have generally decreased when compared with December 2019 EC measurements at each location. This decrease is consistent with increased rainfall volumes. No seasonal comparisons could be assessed during 2020. In general, based on historical EC measurements at some spring locations, the EC is higher during the summer monitoring events, expected to be commiserate with lower rainfall and may be more reflective of seepage. Measured EC has been within historical ranges at each spring, with EC consistently highest at Spring 2 and EC at Spring 2 typically higher compared to the winter spring monitoring events.

It appears that there could be lower flow in the springs in recent years based on the continued dryness at Spring 4, 5 and 7 and the apparently lower flow at Spring 1. It was previously proposed that this may weakly correlate with declining AMRR since 2013, similar to the declining flows/ dry springs that were observed in 2009 before the drought broke. However, there does not appear to be an increase in ponded water, flow or seepage in these springs in response to a significant increase in AMRR between the December 2019 and November 2020 spring surveys.

As discussed in previous reviews Spring 5 has typically been dry since 2009, and Spring 4, Spring 9 and Spring 10 have been influenced by creation of dams/ wetlands in the vicinity of the springs. Increased rainfall and AMRR since January 2020 does not appear to have resulted in SP04, SP05, SP07 and SP10 reporting standing water or spring flows. Therefore, spring conditions at these four locations are not considered to be strongly correlated with increased rainfall volumes.

6.3 Assessment of Impacts to Beneficial Use

Quarrying operations at the site began mid-1970s, monitoring of groundwater levels and of spring water quality (electrical conductivity and other field parameters) has been conducted at the Site since 2001.

As an overview, water is managed at the site via a pump and containment system around the site, with water that is collected in north and south pits, used on site for either dust suppression or in the processing plant.

For management of excess water, Holcim hold an off-site discharge licence from EPA for the discharge of water to Kennedy Creek via the v-notch at Donazzan's Dam.

As part of this licence, Holcim undertake testing during discharge for the parameters defined within the licence, including flow and water quality- primarily TDS. Monitoring of Off-site discharge to Kennedy Creek is undertaken weekly during discharge for water quality and flow as per the EPA licence and Holcim maintain records.

Should quality not comply with the limits set in the EPA licence, then discharge does not occur. Therefore, the impacts on the creek system (beneficial use of maintenance of ecosystems) is considered to be met.

As discussed in Section 6.1.1 observations of groundwater levels continuing to remain within historic measurements and indicates that the access to groundwater for the purpose of beneficial uses outlined in Section 4.0 has not been impinged by decreasing water levels. Further, groundwater seepage and flow has continued to be observed in the springs since the commencement of monitoring. Therefore, where surrounding land users access water, in particular for stock watering, this does not appear to be affected by quarry operations.

Quarry operations are not expected to impact on surrounding groundwater quality, as local groundwater flow is inferred to be towards the pit, and any inflows are captured as part of the on-site water management



network. Groundwater quality monitoring is not required by the EMP, as discussed above the key indicators of impact to surrounding beneficial users are flows at the spring monitoring locations.

A brief review of available water quality records for the site including groundwater bore development records (2014 - 2017), and field measurements at the springs indicate that TDS (based on field measured EC readings) remains within the range as defined by Segment B SEPP (Waters) (1001 – 3500 mg/L), suggesting that groundwater is suitable for the beneficial uses noted in Section 4.0.

Inspection of the data presented in Attachment 3 - Chart 7 shows a relatively stable salinity at most springs since monitoring commenced. Spring number 2 (SP02) has a higher salinity than other springs. Groundwater quality measured in bore development and expressed by the springs is considered suitable for livestock watering and has been since monitoring commenced.

Groundwater quality observed during bore development suggests that salinity varies and exceeds the adopted criteria for maintenance of ecosystems. This is also the case for water quality monitored at adjacent springs. However, this is considered to be the background quality within the aquifers.

Groundwater discharge via springs is considered a natural hydraulic process in the area and as such slightly saline groundwater expression from some springs in the area is considered natural and not an impediment to ecosystem maintenance given the dilution occurring at the spring sites. Further, the key beneficial use of the surface water environment, is managed via the EPA licence as discussed above, whereby, water quality parameters must be met prior to discharge.

Suitability of groundwater for crop irrigation will depend on the crop chosen, based on average root zone salinity thresholds presented in Table 4.2.5 of the ANZECC (2000) guidelines, water quality is likely suitable for most/many field crops fruits, pastures and vegetables, with the exception of some low tolerant species. The stable trend observed in the spring data shows that suitability for crop irrigation has not degraded since monitoring commenced in 2001 and is not likely impeding adjacent land holder beneficial use. TDS is also below the adopted criteria for stock watering.

Based on the available data, the water quality and spring flow observations suggest that recent activities (post 2001) at the guarry have had not impacted on the current surrounding beneficial uses of groundwater.

Registered Groundwater Bores

A search of registered groundwater bore users on the Water Management Information System (WMIS) maintained by DELWP for registered bores within 2 km of the WA174 boundary was undertaken by AECOM in 2020, provided in a summary letter dated 26 May 2020 (AECOM, 2020a). This was completed to understand potential changes in the local groundwater use since the last approved development of the quarry in 2005.

A total of 16 registered groundwater bore users were located within 2 km of the site, with 12 bores registered for stock or domestic consumptive use. A further 4 bores were registered for observation or unknown purposes. No consumptive use bores have been registered within 2 km of the site since 1990 and therefore, no change to the local groundwater use has been identified for the site since the last assessment.

Summary 7.0

The key conclusions of this annual review are as follows:

- Groundwater levels have remained within the range observed in the last two years of monitoring. A slight increase in water level was seen at all bores in the December 2020 monitoring round. However, groundwater levels in MB06, located to the north of the guarry reported increases in water levels between September 2020 and October 2020. This is correlates with a reported increase in rainfall volumes and AMRR.
- Salinity (based on EC levels) of the springs monitored were well within historical levels.
- SP05 was dry, as has been noted since at least 2009, with SP10, also noted to be dry since 2014, due to changed site conditions. SP04 continued to be dry as it has been since 2018. Increased rainfall and AMRR since January 2020 does not appear to have resulted in SP04, SP05, SP07 and SP10 reporting standing water or spring flows. Therefore, spring conditions at these four locations are not considered to be strongly correlated with increased rainfall volumes.



- In summary, the monitoring collected over the 2020 monitoring period does not show any significant changes based on quarry operations.
- Based on the available data, the water quality and spring flow observations suggest that recent activities (post 2001) at the quarry have had not impacted on the current surrounding beneficial uses of groundwater. No additional groundwater bore users registered for consumptive uses were identified within 2 km of the quarry since the last approved development of the quarry in 2005 and associated assessment beneficial uses assessment.

8.0 Recommendations

Based on the 2020 groundwater and spring survey events, the following is recommended:

- During the November 2020 spring survey, it was noted that signage for the labels at spring locations SP01, SP03, SP04 and SP05, located on the southern and western sides of the quarry, were incorrectly labelled. This should be investigated to confirm the correct signage is in place.
- Decrease the number of spring surveys to one event per annual review period. The spring survey should be completed during the same season to capture late spring and summer conditions, when springs are likely not affected by significant periods of rainfall (such as during winter conditions).
- Remove spring locations from the monitoring program where the ground considerations have changed, such as at SP09 and SP10 due to the fire track construction.

9.0 References

AECOM, 2020. 2019 Groundwater and Spring Review, Pakenham Quarry, Letter prepared for Holcim (Australia) Pty Ltd

AECOM, 2020a. Review of Surrounding Groundwater Users. Letter prepared for Holcim (Australia) Pty Ltd Holcim (Australia) Pty Ltd, 2015. Pakenham Quarry Environmental Management Plan, version 3: August 2015.

URS, 2005. Final Report Mount Shamrock Quarry (Pakenham) Proposed Extension Environment Effects Statement Groundwater. Prepared for Readymix Holdings Ltd.

Yours faithfully

BMilaby

Breana McCartney Hvdrogeologist breana.mccartney@aecom.com

Associate Director-Environmental Scientist amie.cullum@aecom.com

Amie Cullum

aallun

Mobile: +61 439 032 421



Attachments

Attachment 1 Figures

Attachment 2 Tables

Attachment 3 Charts

Attachment 4 Site photographs

Attachment 5 2020 Areas of Overburden Placement and Revegetation

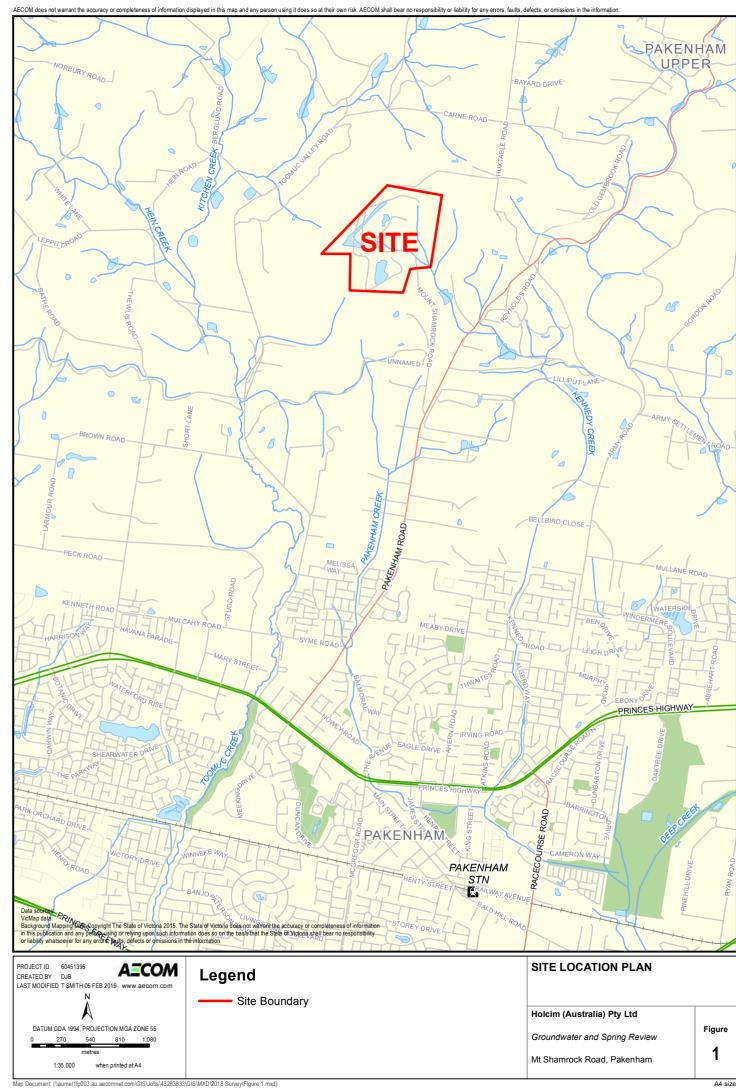
© AECOM Services Pty Limited. All rights reserved.

No use of the contents, concepts, designs, drawings, specifications, plans etc. included in this report is permitted unless and until they are the subject of a written contract between AECOM Services Pty Limited (AECOM) and the addressee of this report. AECOM accepts no liability of any kind for any unauthorised use of the contents of this report and AECOM reserves the right to seek compensation for any such unauthorised use.

Document Delivery

AECOM Services Pty Limited (AECOM) provides this document in either printed format, electronic format or both. AECOM considers the printed version to be binding. The electronic format is provided for the client's convenience and AECOM requests that the client ensures the integrity of this electronic information is maintained. Storage of this electronic information should at a minimum comply with the requirements of the Electronic Transactions Act

Attachment 1 **Figures**





Tenement WA174

NOTE:
* Location not surveyed- approximate only.

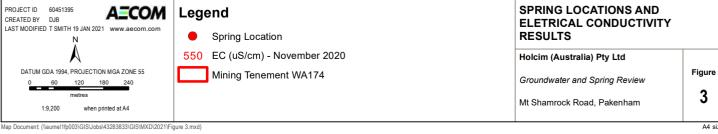
Holcim (Australia) Pty Ltd

Groundwater and Spring Review

Mt Shamrock Road, Pakenham

Figure 2





Attachment 2 **Tables**

Table 1- Current Monitoring Bore Network Mt Shamrock Quarry, Pakenham

Well ID	Installation Date	Top of Well Casing	Eastings (AMG)	Northings (AMG)	Top of Well Screen	op of Well Screen Top of Well Screen Bot		Bottom of Well Screen	Aquifer	Status
		mAHD ¹			mbgl	mAHD	mbgl	mAHD		
MB01	7-Mar-01	216.54	366135.13	5789516	67	149.54	72.5	144.04	WERRIBEE FORMATION	Operational
MB2a	13-Mar-09				14		17		WERRIBEE FORMATION	Destroyed
MB02b	22-Oct-14	174.64	366344.3	5790135.03	8.8	165.84	11.8	162.84	WERRIBEE FORMATION	Decomissioned
MB02c	17-Jan-17	191.68	366232.07	5790211.78	33.77	157.91	36.77	154.91	WERRIBEE FORMATION	Operational
MB03	6-Mar-01	229.69	365817.18	5789879.64	71	158.69	77	152.69	WERRIBEE FORMATION	Destroyed
MB03b	24-Oct-14	209.9	365739.25	5790087.04	49	160.9	52	157.9	WERRIBEE FORMATION	Operational
MB04a	13-Mar-09				8.7		11.7		OLDER VOLCANICS	Destroyed
MB04b	22-Oct-14	174.7	366342.72	5790133.59	1	173.7	1.5	173.2	OLDER VOLCANICS	Decomissioned
MB04c	17-Jan-17	191.84	366233.33	5790213.41	30.4	161.44	30.9	160.94	OLDER VOLCANICS	Operational
MB05	6-Mar-01	229.84	365820.83	5789879.07	51	178.84	57	172.84	OLDER VOLCANICS	Decomissioned
MB05b	27-Oct-14	209.55	365736.94	5790087.88	40	169.55	46	163.55	OLDER VOLCANICS	Operational
MB06	13-Mar-01	219.56	366321.06	5790488.4	44	175.56	50	169.56	OLDER VOLCANICS	Operational

mAHD meters above Australian Height Datum

AMG Australian Map Grid

6/4/01 7/5/01 1 7/5/01 1 31/5/01 1 31/5/01 1 31/5/01 1 31/5/01 1 31/5/01 1 31/5/01 1 31/5/01 1 31/5/01 1 31/5/01 1 31/5/01 1 31/6/01 1 32/6/01 1 32/6/01 1 32/6/01 1 32/6/01 1 32/7/01 1 32/7/01 1 32/8/01 1 39/8/01 1 30/8/01 1 1 30/9/01 1 1 30/9/01 1 1 30/1/2001 1 1 1/11/2001 1 1/11/2001 1 1/11/2001 1 1/11/2001 1 1/11/2001 1 1/10/2002 1 1/10/2/2003 1 1/1/1/2003 1 1/1/1/2004 1 1/10/2003 1 1/1/2/2008 1 1 8/08/2009 1 1 8/08/2009 1 1 8/08/2009 1 1 8/08/2009 1 1 1/09/2009 1 1 1/09/2001 1 1 1/09/2001 1 1 1/09/2001 1 1 1/09/2001 1 1 1/09/2001 1 1 1/09/2001 1 1 1/09/2001 1 1 1 1/09/2001 1 1 1 1/09/2001 1 1 1 1 1/09/2001 1 1 1 1 1/09/2001 1 1 1 1 1 1/09/2001 1 1 1 1 1 1 1 1 1 1 1 1 1 1 1 1 1 1	175.84	(Werribee)- Relative Water Level mAHD	Relative Water Level mAHD	(Older Volcanics)- Relative Water Level mAHD	Volcanics)- Relative Water Level mAHD	MB06 (Older Volcanics)- Relative Water Level mAHD	
7/5/01 1 1 24/5/01 1 1 24/5/01 1 1 31/5/01 1 1 7/6/01 1 1 14/6/01 1 1 14/6/01 1 1 14/6/01 1 1 21/6/01 1 1 28/6/01 1 1 5/7/01 1 1 12/7/01 1 1 19/7/01 1 1 19/7/01 1 1 28/6/1 1 1 28/6/1 1 1 28/6/1 1 1 28/6/1 1 1 28/6/1 1 1 28/6/1 1 1 28/6/1 1 1 28/8/01 1 1 28/8/01 1 1 30/8/01 1 1 30/8/01 1 1 23/8/01 1 1 23/8/01 1 1 23/8/01 1 1 23/8/01 1 1 23/8/01 1 1 23/8/01 1 1 23/8/01 1 1 23/8/01 1 1 23/8/01 1 1 23/8/01 1 1 25/9/01 1 1 25/9/01 1 1 25/9/01 1 1 25/9/01 1 1 25/9/01 1 1 25/10/2001 1 1 11/10/01 1 1 11/10/01 1 1 11/10/01 1 1 11/10/01 1 1 15/11/2001 1 1 22/11/2001 1 1 22/11/2001 1 1 22/11/2001 1 1 22/11/2001 1 1 22/11/2001 1 1 11/01/2002 1 1 11/01/2002 1 1 11/02/2002 1 1 11/02/2002 1 1 11/02/2002 1 1 11/02/2002 1 1 11/02/2002 1 1 11/02/2002 1 1 11/02/2002 1 1 11/06/2003 1 1 11/09/2003 1 1 11/09/2003 1 1 11/09/2003 1 1 11/09/2003 1 1 11/09/2003 1 1 11/09/2003 1 1 11/09/2003 1 1 11/09/2004 1 1 13/01/2005 1 1 30/01/2005 1 1 30/01/2006 1 1 13/01/2009 1 1 18/06/2010 1 1 14/06/2011 1 1 14/06/2011 1 1 14/01/2012 1 1 14/01/2012 1 1 14/01/2012 1 1 14/01/2012 1 1 14/01/2012 1 1 14/01/2011 1 1 14/01/2012 1 1 14/01/2012 1 1 14/01/2012 1 1 14/01/2012 1 14/01/2012 1 1 14/01/2012 1 1 14/01/2012 1 1 14/01/2012 1 1 14/01/2012 1 1 14/01/2012 1 1 14/01/2012 1 1 14/01/2012 1 1 14/01/2012 1 1 14/01/2012 1 1 14/01/2012 1 1 14/01/2012 1 1 14/01/2012 1 19/07/2012 1 1		163.35	180.16	163.55	183.76	177.84	
24/5/01 1 31/5/01 1 7/6/01 1 14/6/01 1 14/6/01 1 121/6/01 1 15/7/01 1 15/7/01 1 19/7/01 1 19/7/01 1 19/7/01 1 19/7/01 1 19/7/01 1 19/7/01 1 19/7/01 1 19/8/01 1 18/8/01 1 18/8/01 1 18/8/01 1 18/8/01 1 18/8/01 1 18/9/01 1 18/9/01 1 13/9/01 1 13/9/01 1 13/9/01 1 13/9/01 1 13/9/01 1 13/9/01 1 13/9/01 1 14/10/01 1 14/10/01 1 15/11/2001 1 14/10/2001 1 15/11/2001 1 15/11/2001 1 15/11/2001 1 15/11/2001 1 15/11/2001 1 15/11/2001 1 15/11/2001 1 15/11/2001 1 11/01/2002 1 11/01/2002 1 11/01/2002 1 11/02/2002 1 11/02/2002 1 11/02/2002 1 11/02/2002 1 11/02/2002 1 11/02/2002 1 11/02/2002 1 11/02/2002 1 11/02/2003 1 11/03/2003 1 11/09/2003 1 11/09/2003 1 11/09/2003 1 11/09/2003 1 11/09/2003 1 11/09/2003 1 11/09/2004 1 11/09/2009 1 13/01/2004 1 13/01/2005 1 13/01/2006 1 13/01/2007 1 13/01/2008 1 14/01/2009 1 18/06/2009 1 18/06/2009 1 18/06/2009 1 18/06/2009 1 11/03/2011 1 14/06/2011 1 14/06/2011 1 14/06/2011 1 14/06/2011 1 14/09/2012 1 14/01/2012 1	#N/A	163.35	#N/A	163.39	#N/A	#N/A	
31/5/01 1 7/6/01 1 14/6/01 1 14/6/01 1 21/6/01 1 28/6/01 1 15/7/01 1 12/7/01 1 12/7/01 1 19/7/01 1 19/7/01 1 19/7/01 1 19/7/01 1 19/7/01 1 19/8/01 1 16/8/01 1 16/8/01 1 16/8/01 1 16/8/01 1 16/8/01 1 16/8/01 1 13/9/01 1 13/9/01 1 13/9/01 1 13/9/01 1 13/9/01 1 13/9/01 1 13/9/01 1 14/10/01 1 11/10/01 1 11/10/01 1 11/10/01 1 11/10/2001 1 11/11/2001 1 15/11/2001 1 15/11/2001 1 15/11/2001 1 15/11/2001 1 15/11/2001 1 15/11/2001 1 15/11/2001 1 15/11/2001 1 15/11/2001 1 15/11/2001 1 15/11/2001 1 15/11/2001 1 15/11/2001 1 11/01/2002 1 11/02/2003 1 11/02/2004 1 11/02/2004 1 11/02/2005 1 11/02/2009 1 11/02/2009 1 11/02/2009 1 11/02/2009 1 11/02/2009 1 11/02/2011 1 14/02/2011 1 14/02/2012 1 14/02/2012 1 12/04/2	175.75	163.63	180.26	163.56	183.55	177.21	
7/6/01 1 14/6/01 1 14/6/01 1 21/6/01 2 1/6/01 1 28/6/01 1 5/7/01 1 15/7/01 1 12/7/01 1 19/7/01 1 26/7/01 1 26/7/01 1 26/7/01 1 26/7/01 1 27/8/01 1 28/8/01 1 28/8/01 1 28/8/01 1 28/8/01 1 23/8/01 1 23/8/01 1 23/8/01 1 23/8/01 1 23/8/01 1 23/8/01 1 23/8/01 1 23/8/01 1 23/8/01 1 23/8/01 1 20/9/01 1 20/9/01 1 27/9/01 1 27/9/01 1 4/10/01 1 14/10/01 1 11/10/01 1 11/10/01 1 11/11/2001 1 11/11/2001 1 15/11/2001 1 15/11/2001 1 15/11/2001 1 15/11/2001 1 15/11/2001 1 15/11/2001 1 15/11/2001 1 15/11/2001 1 15/11/2001 1 15/11/2001 1 11/01/2002 1 11/01/2002 1 11/02/2002 1 11/03/2003 1 1/11/2003 1 1/11/2003 1 1/11/2004 1 13/01/2005 1 14/01/2006 1 18/06/2009 1 14/06/2011 1 14/06/2011 1 14/06/2011 1 14/06/2011 1 14/06/2012 1 12/06/2012 1 12/06/2012 1 12/06/2012 1 12/06/2012 1 12/06/2012 1 12/06/2012 1 12/06/2012 1 12/06/2012 1 19/07/2012 1	175.94 175.92	163.67 163.62	180.40 180.32	163.55 163.57	183.46 183.36	177.00 176.87	
14/6/01 1 21/6/01 1 21/6/01 1 28/6/01 1 5/7/01 1 15/7/01 1 19/7/01 1 19/7/01 1 19/7/01 1 19/7/01 1 26/7/01 1 2/8/01 1 19/8/01 1 16/8/01 1 16/8/01 1 13/8/01 1 30/8/01 1 13/9/01 1 13/9/01 1 13/9/01 1 12/9/01 1 12/9/01 1 12/9/01 1 12/9/01 1 12/9/01 1 12/9/01 1 12/9/01 1 12/9/01 1 12/9/01 1 14/10/01 1 14/10/01 1 14/10/01 1 14/10/01 1 14/10/001 1 15/11/2001 1 15/11/2001 1 15/11/2001 1 15/11/2001 1 11/01/2002 1 11/01/2002 1 11/01/2002 1 11/01/2002 1 11/01/2002 1 11/02/2002 1 11/02/2002 1 11/02/2002 1 11/02/2002 1 11/02/2002 1 11/02/2002 1 11/02/2002 1 11/02/2002 1 11/02/2002 1 11/02/2002 1 11/02/2002 1 11/02/2002 1 11/02/2002 1 11/02/2002 1 11/02/2002 1 11/02/2002 1 11/02/2002 1 11/02/2002 1 11/02/2004 1 11/02/2003 1 11/09/2003 1 11/09/2003 1 11/09/2003 1 11/09/2004 1 11/09/2003 1 11/09/2004 1 11/09/2009 1 11/09/2004 1 11/01/2005 1 13/01/2006 1 13/01/2006 1 13/01/2009 1 18/06/2009 1 18/06/2009 1 18/06/2009 1 18/06/2009 1 18/06/2009 1 18/06/2009 1 18/06/2009 1 18/06/2009 1 18/06/2009 1 18/06/2010 1 15/06/2011 1 14/01/2012 1 14/01/2012 1 14/01/2012 1 14/01/2012 1 14/01/2012 1 14/01/2012 1 14/01/2012 1 12/04/2012 1 14/01/2012 1 12/04/2012 1	175.92	163.63	180.33	163.50	183.34	176.87	
21/6/01 1 28/6/01 1 5/7/01 1 5/7/01 1 11/7/01 1 11/7/01 1 19/7/01 1 19/7/01 1 19/7/01 1 19/7/01 1 19/7/01 1 19/7/01 1 19/8/01 1 18/8/01 1 16/8/01 1 16/8/01 1 13/9/01 1 13/9/01 1 13/9/01 1 13/9/01 1 13/9/01 1 13/9/01 1 13/9/01 1 12/7/9/01 1 14/10/01 1 14/10/01 1 14/10/01 1 14/10/01 1 14/10/001 1 14/10/001 1 15/11/2001 1 15/11/2001 1 15/11/2001 1 15/11/2001 1 15/11/2001 1 15/11/2001 1 11/01/2002 1 18/01/2002 1 11/01/2002 1 11/02/2003 1 11/02/2004 1 11/01/2004 1 13/01/2003 1 11/09/2003 1 11/09/2003 1 11/09/2003 1 11/09/2004 1 11/01/2004 1 13/01/2005 1 20/03/2008 1 18/07/2008 1 18/07/2008 1 18/07/2009 1 18/08/2009 1 18/08/2009 1 18/08/2009 1 18/08/2009 1 18/08/2009 1 18/08/2009 1 18/08/2009 1 18/08/2009 1 18/08/2009 1 18/08/2009 1 18/08/2009 1 18/08/2009 1 18/08/2009 1 11/03/2011 1 14/01/2011 1 14/01/2011 1 14/01/2012 1 12/04/2012 1 12/04/2012 1 12/04/2012 1 12/04/2012 1 12/04/2012 1 12/04/2012 1 19/07/2012 1	176.04	163.70	180.32	163.75	183.30	176.77	
28/6/01 1 5/7/01 1 12/7/01 1 12/7/01 1 19/7/01 1 19/7/01 1 26/7/01 1 26/7/01 1 26/7/01 1 27/8/01 1 28/8/01 1 30/8/01 1 30/8/01 1 30/8/01 1 13/9/01 1 13/9/01 1 13/9/01 1 13/9/01 1 13/9/01 1 13/9/01 1 13/9/01 1 13/9/01 1 14/10/01 1 11/10/01 1 11/10/01 1 11/10/01 1 11/10/001 1 11/10/2001 1 11/11/2001 1 15/11/2001 1 15/11/2001 1 15/11/2001 1 15/11/2001 1 15/11/2001 1 15/11/2001 1 15/11/2001 1 15/11/2001 1 15/11/2001 1 15/11/2001 1 15/11/2001 1 15/11/2001 1 15/11/2001 1 15/11/2001 1 11/01/2002 1 11/01/2002 1 11/01/2002 1 11/02/2003 1 11/02/2003 1 11/02/2003 1 11/02/2003 1 11/02/2003 1 11/02/2003 1 11/02/2003 1 11/02/2003 1 11/02/2004 1 11/02/2003 1 11/02/2004 1 11/02/2009 1 18/06/2009 1 18/06/2009 1 18/06/2009 1 18/06/2009 1 18/06/2009 1 18/06/2009 1 18/06/2009 1 18/06/2009 1 18/06/2009 1 18/06/2009 1 18/06/2010 1 10/02/2011 1 14/02/2011 1 14/02/2011 1 14/02/2011 1 14/02/2011 1 14/02/2012 1 12/04/2012 1 12/	176.01	163.87	180.25	163.68	183.23	176.78	
12/7/01 1 19/7/01 1 19/7/01 1 19/7/01 1 19/7/01 1 12/8/01 1 18/8/01 1 18/8/01 1 18/8/01 1 18/8/01 1 18/8/01 1 18/9/01 1 18/9/01 1 13/9/01 1 13/9/01 1 13/9/01 1 12/9/01 1 12/9/01 1 12/9/01 1 12/9/01 1 12/9/01 1 12/9/01 1 14/10/01 1 11/10/01 1 11/10/01 1 11/10/01 1 11/10/01 1 11/10/01 1 11/10/01 1 11/10/01 1 11/10/01 1 11/10/001 1 12/11/2001 1 12/11/2001 1 12/11/2001 1 12/11/2001 1 11/01/2002 1 11/01/2002 1 11/01/2002 1 11/01/2002 1 11/02/2002 1 11/02/2002 1 11/02/2002 1 11/02/2002 1 11/02/2002 1 11/02/2002 1 11/02/2002 1 11/02/2002 1 11/02/2002 1 11/02/2002 1 11/02/2002 1 11/02/2002 1 11/02/2002 1 11/02/2002 1 11/02/2002 1 11/02/2002 1 11/02/2002 1 11/02/2004 1 11/02/2003 1 11/09/2003 1 11/09/2003 1 11/09/2003 1 11/09/2003 1 11/10/2004 1 13/01/2005 1 13/01/2004 1 13/01/2005 1 13/01/2006 1 14/03/2009 1 18/06/2009 1 18/06/2009 1 18/06/2009 1 18/06/2009 1 18/06/2009 1 18/06/2010 1 1/03/2011 1 14/06/2011 1 14/09/2011 1 14/09/2011 1 14/09/2011 1 14/01/2012 1 12/09/2012 1 12/09/2012 1 12/09/2012 1 12/09/2012 1	175.95	163.75	180.18	163.51	183.04	176.62	
19/7/01 1 26/7/01 1 26/7/01 1 27/8/01 1 28/8/01 1 16/8/01 1 16/8/01 1 16/8/01 1 30/8/01 1 30/8/01 1 30/8/01 1 13/9/01 1 20/9/01 1 20/9/01 1 27/9/01 1 17/19/01 1 17/19/01 1 11/10/01 1 11/10/01 1 11/10/01 1 11/10/001 1 11/10/2001 1 11/11/2001 1 11/11/2001 1 15/11/2001 1 15/11/2001 1 15/11/2001 1 15/11/2001 1 15/11/2001 1 15/11/2001 1 11/11/2001 1 11/11/2001 1 11/11/2001 1 11/11/2001 1 11/11/2001 1 11/11/2001 1 11/11/2001 1 11/11/2001 1 11/11/2001 1 11/11/2001 1 11/11/2001 1 11/11/2001 1 11/11/2001 1 11/11/2002 1 11/01/2002 1 11/01/2002 1 11/02/2003 1 11/02/2003 1 11/02/2004 1 11/03/2003 1 11/03/2004 1 11/03/2006 1 12/04/2009 1 18/06/2009 1 18/06/2009 1 18/06/2009 1 18/06/2009 1 18/06/2010 1 13/12/2009 1 18/06/2010 1 16/06/2011 1 16/06/2011 1 16/06/2011 1 16/09/2011 1 11/03/2012 1 12/04/2012 1 12/04/2012 1 12/04/2012 1 12/04/2012 1 12/04/2012 1 12/04/2012 1 12/04/2012 1 12/04/2012 1 12/04/2012 1 12/04/2012 1	176.00	163.73	180.23	163.48	183.13	176.61	
26/7/01 1 2/8/01 1 1/8	175.96	163.73	180.14	163.59	183.02	176.56	
2/8/01 1 1 9/8/01 1 1 16/8/01 1 1 16/8/01 1 1 23/8/01 1 1 30/8/01 1 1 30/8/01 1 1 30/8/01 1 1 30/8/01 1 1 30/8/01 1 1 23/8/01 1 1 20/9/01 1 1 20/9/01 1 1 20/9/01 1 1 20/9/01 1 1 27/9/01 1 1 1/10/01 1 1 1/10/01 1 1 1/10/01 1 1 1/10/001 1 1 1/10/2001 1 1 1/10/2001 1 1 1/10/2001 1 1 15/11/2001 1 1 22/11/2001 1 1 22/11/2001 1 1 20/12/2001 1 1 20/12/2001 1 1 1/01/2002 1 1 1/01/2002 1 1 1/01/2002 1 1 1/02/2003 1 1 1/02/2003 1 1 1/02/2003 1 1 1/02/2004 1 1 1 1/02/2004 1 1 1 1/02/2004 1 1 1 1/02/2004 1 1 1 1 1/02/2004 1 1 1 1 1/02/2009 1 1 1 1 1/02/2009 1 1 1 1/02/2009 1 1 1 1/02/2009 1 1 1 1/02/2011 1 1 1 1/03/2011 1 1 1 1/03/2011 1 1 1 1/03/2011 1 1 1 1/03/2011 1 1 1 1/03/2011 1 1 1 1/03/2012 1 1 1 1 1/03/2012 1 1 1 1 1/03/2012 1 1 1 1 1/03/2012 1 1 1 1 1/03/2012 1 1 1 1 1/03/2012 1 1 1	175.95	163.75	180.11	163.56	182.95	176.52	
9/8/01 1 16/8/01 1 23/8/01 3 18/8/01 1 30/8/01 1 6/9/01 1 13/9/01 1 20/9/01 1 20/9/01 1 27/9/01 1 4/10/01 1 11/10/01 1 11/10/01 1 11/10/01 1 11/10/01 1 11/10/01 1 11/10/01 1 11/10/01 1 11/10/2001 1 1/11/2002 1 1/10/2002 1 1/10/2002 1 1/10/2002 1 1/10/2002 1 1/10/2002 1 1/10/2003 1 1/10/2003 1 1/11/2003 1 1/11/2003 1 1/11/2003 1 1/11/2004 1 1/10/2003 1 1/11/2004 1 1/10/2004 1 1/10/2004 1 1/10/2005 1 1/11/2006 1 1/11/2006 1 1/11/2007/2004 1 1/11/2006 1 1/11/2007/2004 1 1/11/2005 1 1/11/2006 1 1/11/2006 1 1/11/2007/2008 1 1/11/2009 1 1/11/2009 1 1/11/2009 1 1/11/2009 1 1/11/2009 1 1/11/2009 1 1/11/2009 1 1/11/2009 1 1/11/2009 1 1/11/2009 1 1/10/2009 1 1/11/2009 1 1/10/2009 1 1/10/2009 1 1/10/2009 1 1/10/2001	175.95	163.74	180.05	163.45	182.87	176.54	
16/8/01 1 1 23/8/01 1 1 30/8/01 1 1 30/8/01 1 1 1 36/9/01 1 1 1 30/9/01 1 1 1 20/9/01 1 1 20/9/01 1 1 20/9/01 1 1 20/9/01 1 1 20/9/01 1 1 1 1/10/01 1 1 1/10/01 1 1 1/10/001 1 1 1/10/2001 1 1 1/11/2001 1 1 15/11/2001 1 1 15/11/2001 1 1 20/11/2001 1 1 20/11/2001 1 1 30/11/2001 1 1 30/11/2001 1 1 30/11/2001 1 1 30/11/2001 1 1 1/10/2002 1 1 1/10/2002 1 1 1/10/2002 1 1 1/10/2002 1 1 1/10/2002 1 1 1/10/2002 1 1 1/10/2002 1 1 1/10/2003 1 1 1/10/2002 1 1 1/10/2002 1 1 1/10/2002 1 1 1/10/2002 1 1 1/10/2002 1 1 1/10/2002 1 1 1/10/2002 1 1 1/10/2002 1 1 1/10/2002 1 1 1/10/2002 1 1 1/10/2002 1 1 1/10/2002 1 1 1/10/2002 1 1 1/10/2002 1 1 1/10/2003 1 1 1 1/10/2003 1 1 1 1 1/10/2003 1 1 1 1 1/10/2003 1 1 1 1 1/10/2003 1 1 1 1 1 1/10/2003 1 1 1 1 1 1/10/2003 1 1 1 1 1 1/10/2003 1 1 1 1 1 1/10/2003 1 1 1 1 1 1/10/2003 1 1 1 1 1 1/10/2003 1 1 1 1 1 1/10/2003 1 1 1 1 1 1/10/2003 1 1 1 1 1 1/10/2003 1 1 1 1 1/10/2003 1 1 1 1 1 1/10/2003 1 1 1 1 1 1/10/2003 1 1 1 1 1 1/10/2003 1 1 1 1 1 1/10/2003 1 1 1 1 1 1/10/2003 1 1 1 1 1 1/10/2003 1 1 1 1 1 1/10/2003 1 1 1 1 1 1/10/2003 1 1 1 1 1 1/10/2003 1 1 1 1 1 1/10/2003 1 1 1 1 1 1/10/2003 1 1 1 1 1 1/10/2003	175.93	163.76	180.02	163.63	182.85	176.52	
23/8/01 1 30/8/01 1 16/9/01 1 17/9/01 1 20/9/01 1 27/9/01 1 27/9/01 1 4/10/01 1 18/10/2001 1 18/10/2001 1 18/10/2001 1 18/10/2001 1 18/10/2001 1 18/10/2001 1 18/11/2001 1 18/11/2001 1 15/11/2001 1 15/11/2001 1 15/11/2001 1 15/11/2001 1 15/11/2001 1 15/11/2001 1 15/11/2001 1 15/11/2001 1 17/12/2001 1 17/12/2001 1 17/12/2001 1 17/12/2001 1 11/01/2002 1 11/01/2002 1 11/01/2002 1 11/01/2002 1 11/02/2002 1 11/02/2002 1 11/02/2003 1 11/02/2003 1 11/03/2003 1 11/10/2003 1 11/10/2004 1 11/09/2003 1 11/10/2004 1 11/10/2004 1 11/10/2009 1 11/10/2009 1 11/10/2009 1 11/10/2009 1 11/10/2009 1 11/10/2009 1 11/10/2009 1 11/10/2009 1 11/10/2009 1 11/10/2009 1 11/10/2001 1 11/10/2011 1 11/10/2011 1 11/10/2012 1 12/04/2012 1	175.94	163.75	180.05	163.48	182.84	176.46	
30/8/01 1 6/9/01 1 13/9/01 1 13/9/01 1 20/9/01 1 27/9/01 1 27/9/01 1 4/10/01 1 11/10/01 1 11/10/01 1 11/10/01 1 11/10/01 1 18/10/2001 1 25/10/2001 1 15/11/2001 1 15/11/2001 1 15/11/2001 1 22/11/2001 1 22/11/2001 1 22/11/2001 1 12/11/2001 1 12/11/2001 1 12/11/2001 1 12/11/2001 1 12/11/2001 1 1/10/2002 1 18/01/2002 1 11/01/2002 1 11/01/2002 1 11/02/2002 1 11/02/2002 1 11/02/2002 1 11/02/2002 1 11/02/2003 1 11/02/2003 1 11/09/2003 1 11/09/2003 1 11/09/2003 1 11/09/2004 1 19/05/2004 1 10/11/2004 1 11/03/2010 1 11/03/2010 1 11/03/2011 1 14/01/2011 1 14/01/2011 1 14/01/2012 1 12/04/2012 1 12/04/2012 1 19/05/2012 1	175.91 175.86	163.57 163.85	180.00 179.94	163.45 163.77	182.75 182.68	176.51 176.33	
6/9/01 1 13/9/01 20/9/01 1 20/9/01 1 27/9/01 1 4/10/01 1 14/10/01 1 11/10/01 1 18/10/2001 1 18/10/2001 1 1/11/2001 1 1/11/2001 1 1/11/2001 1 15/11/2001 1 15/11/2001 1 15/11/2001 1 15/11/2001 1 15/11/2001 1 10/11/2001 1 10/11/2001 1 10/11/2001 1 11/01/2001 1 11/01/2001 1 11/01/2002 1 11/01/2002 1 11/01/2002 1 11/01/2002 1 11/02/2002 1 11/02/2002 1 11/02/2002 1 11/02/2003 1 11/02/2003 1 11/09/2003 1 11/09/2003 1 11/09/2003 1 11/10/2004 1 11/10/2004 1 11/10/2004 1 11/10/2004 1 11/10/2005 1 12/07/2004 1 11/10/1/2005 1 12/07/2008 1 18/06/2009 1 18/06/2009 1 18/06/2009 1 18/06/2009 1 18/06/2010 1 15/06/2011 1 14/06/2011 1 14/01/2012 1 12/00/2012 1 12/00/2012 1 12/00/2012 1 12/00/2012 1 12/00/2012 1 12/00/2012 1 19/07/2012 1	175.86	163.78	179.91	163.60	182.60	176.38	
13/9/01 1 20/9/01 1 20/9/01 1 27/9/01 1 4/10/01 1 11/10/01 1 11/10/01 1 11/10/01 1 11/10/001 1 11/10/2001 1 18/10/2001 1 16/11/2001 1 15/11/2001 1 15/11/2001 1 15/11/2001 1 130/11/2001 1 130/11/2001 1 130/11/2001 1 14/02/2001 1 14/02/2001 1 14/02/2002 1 18/01/2002 1 18/01/2002 1 11/02/2002 1 11/02/2002 1 11/02/2002 1 11/02/2002 1 11/02/2002 1 11/02/2002 1 11/02/2002 1 11/02/2003 1 11/02/2003 1 11/02/2003 1 11/02/2004 1 11/04/2003 1 11/09/2003 1 11/10/2004 1 13/01/2008 1 11/10/2008 1 11/10/2009 1 11/10/2009 1 11/10/2009 1 11/10/2009 1 11/10/2009 1 11/10/2009 1 11/10/2009 1 11/10/2009 1 11/10/2009 1 11/10/2009 1 11/10/2009 1 18/06/2009 1 18/06/2009 1 18/06/2009 1 18/06/2009 1 18/06/2009 1 18/06/2009 1 11/03/2010 1 11/03/2010 1 11/03/2010 1 11/03/2010 1 11/03/2010 1 11/03/2010 1 11/03/2010 1 11/03/2011 1 11/03/2011 1 11/03/2011 1 11/03/2011 1 11/03/2012 1 12/04/2012 1 12/04/2012 1 12/04/2012 1 12/04/2012 1 12/04/2012 1 12/04/2012 1 12/04/2012 1 12/04/2012 1 12/04/2012 1 12/04/2012 1 12/04/2012 1 12/04/2012 1 12/04/2012 1 12/04/2012 1 12/04/2012 1 12/04/2012 1 12/04/2012 1	175.74	163.82	179.94	163.53	182.53	176.38	
20/9/01 1 27/9/01 1 27/9/01 1 4/10/01 1 14/10/01 1 18/10/2001 1 18/10/2001 1 18/10/2001 1 18/10/2001 1 18/11/2001 1 16/11/2001 1 15/11/2001 1 15/11/2001 1 15/11/2001 1 15/11/2001 1 15/11/2001 1 17/12/2001 1 17/12/2001 1 17/12/2001 1 11/01/2002 1 11/01/2002 1 11/02/2002 1 11/02/2002 1 11/02/2002 1 11/02/2002 1 11/02/2003 1 11/02/2003 1 11/02/2003 1 11/02/2003 1 11/03/2003 1 11/10/2003 1 13/10/2003 1 13/10/2003 1 13/10/2003 1 13/10/2003 1 13/10/2003 1 13/10/2003 1 13/10/2003 1 11/10/2004 1 11/03/2004 1 11/10/2004 1 11/10/2004 1 11/10/2004 1 11/10/2005 1 11/10/2006 1 11/10/2009 1 11/10/2009 1 11/10/2009 1 11/10/2009 1 11/10/2010 1 11/10/2011 1 11/10/2011 1 11/10/2011 1 11/10/2011 1 11/10/2012 1 12/04/2012 1 12/04/2012 1 12/04/2012 1 12/04/2012 1 12/04/2012 1 12/04/2012 1 12/04/2012 1 12/04/2012 1 12/04/2012 1 12/04/2012 1 12/04/2012 1 12/04/2012 1 12/04/2012 1	175.91	163.89	179.82	163.53	182.55	176.36	
27/9/01 1 4/10/01 1 11/10/01 1 11/10/01 1 11/10/01 1 18/10/2001 1 25/10/2001 1 18/10/2001 1 18/11/2001 1 15/11/2001 1 15/11/2001 1 15/11/2001 1 22/11/2001 1 22/11/2001 1 22/11/2001 1 1/01/2001 1 1/01/2002 1 18/01/2002 1 18/01/2002 1 11/02/2002 1 11/02/2002 1 11/02/2002 1 11/02/2002 1 11/02/2002 1 11/02/2002 1 11/02/2003 1 11/02/2003 1 11/02/2004 1 11/06/2003 1 11/06/2003 1 11/09/2003 1 11/09/2003 1 11/09/2003 1 11/09/2004 1 13/09/2004 1 19/05/2008 1 18/06/2009 1 18/06/2009 1 18/06/2009 1 18/06/2009 1 18/06/2010 1 15/06/2011 1 14/01/2011 1 14/01/2011 1 14/01/2012 1 12/04/2012 1 12/04/2012 1 12/04/2012 1 19/07/2012 1	175.89	163.87	179.75	163.46	182.50	176.51	
4/10/01 1 11/10/01 1 11/10/01 1 18/10/2001 1 18/10/2001 1 18/10/2001 1 1/11/2001 1 1/11/2001 1 15/11/2001 1 15/11/2001 1 15/11/2001 1 15/11/2001 1 13/01/2001 1 17/12/2001 1 17/12/2001 1 17/12/2001 1 17/12/2001 1 11/01/2002 1 18/01/2002 1 18/01/2002 1 11/02/2002 1 11/02/2002 1 11/02/2002 1 11/02/2002 1 11/02/2002 1 11/02/2003 1 11/02/2003 1 11/06/2003 1 11/06/2003 1 11/09/2003 1 11/109/2003 1 11/109/2003 1 11/109/2003 1 11/109/2003 1 11/109/2003 1 11/109/2003 1 11/109/2003 1 11/109/2003 1 11/109/2003 1 11/109/2003 1 11/109/2003 1 11/109/2003 1 11/109/2003 1 11/109/2003 1 11/109/2003 1 11/109/2003 1 11/109/2004 1 11/10/2005 1 11/09/2004 1 10/11/2004 1 13/01/2005 1 18/06/2009 1 18/06/2009 1 18/06/2009 1 18/06/2009 1 18/06/2009 1 18/06/2010 1 15/06/2010 1 15/06/2010 1 16/06/2011 1 14/03/2011 1 14/06/2011 1 14/01/2012 1 12/04/2012 1 12/04/2012 1 12/04/2012 1 11/09/2012 1	175.89	163.75	179.70	163.54	182.55	176.56	
11/10/01 1 18/10/2001 1 18/10/2001 1 18/10/2001 1 18/10/2001 1 1/11/2001 1 1/11/2001 1 1/11/2001 1 1/11/2001 1 1/11/2001 1 1/5/11/2001 1 1/5/11/2001 1 1/5/12/2001 1 1/10/2002 1 18/01/2002 1 18/01/2002 1 1/02/2003 1 1/02/2003 1 1/02/2003 1 1/02/2003 1 1/02/2003 1 1/02/2003 1 1/02/2003 1 1/02/2003 1 1/02/2003 1 1/02/2003 1 1/02/2003 1 1/02/2003 1 1/02/2003 1 1/02/2004 1 1/03/2004 1 1/03/2004 1 1/03/2006 1 1/03/2008 1 1/03/2008 1 1/03/2008 1 1/03/2009 1 1/03/2009 1 1/03/2009 1 1/03/2009 1 1/03/2009 1 1/03/2010 1 1/03/2011 1 1/03/2011 1 1/03/2011 1 1/03/2011 1 1/03/2012 1 1/03/2012 1 1/03/2012 1 1/03/2012 1 1/03/2012 1 1/03/2012 1 1/03/2012 1 1/03/2012 1 1/03/2012 1 1/03/2012 1 1/03/2012 1 1/03/2012 1 1/03/2012 1 1/03/2012 1 1/03/2012 1 1/03/2012 1 1/03/2012 1 1/03/2012 1	175.89	163.64	179.78	163.53	182.65	176.68	
18/10/2001 1 28/10/2001 1 1/11/2001 1 1/11/2001 1 15/11/2001 1 15/11/2001 1 15/11/2001 1 15/11/2001 1 15/11/2001 1 130/11/2001 1 120/11/2001 1 120/11/2001 1 1/10/2001 1 1/10/2002 1 11/01/2002 1 11/01/2002 1 11/02/2002 1 11/02/2002 1 11/02/2002 1 11/02/2002 1 11/02/2002 1 11/02/2002 1 11/02/2002 1 11/02/2003 1 11/09/2003 1 11/09/2003 1 11/09/2003 1 11/09/2003 1 11/09/2003 1 11/09/2004 1 12/07/2004 1 13/01/2005 1 14/07/2004 1 18/07/2004 1 13/01/2005 1 18/07/2008 1 18/07/2008 1 18/07/2008 1 18/07/2009 1 18/07/2009 1 18/08/2009 1 18/08/2009 1 18/08/2009 1 18/08/2009 1 18/08/2009 1 18/08/2009 1 18/08/2010 1 15/06/2011 1 14/03/2011 1 14/03/2011 1 14/07/2012 1 12/04/2012 1 19/07/2012 1	175.93	163.63	179.80	163.55	182.69	176.78	
1/11/2001 1 8/11/2001 1 15/11/2001 1 15/11/2001 1 15/11/2001 1 13/01/2001 1 3/01/2001 1 3/01/2001 1 1/01/2001 1 1/01/2001 1 1/01/2002 1 18/01/2002 1 18/01/2002 1 11/02/2002 1 11/02/2002 1 11/02/2002 1 11/02/2002 1 11/02/2002 1 11/02/2002 1 11/02/2002 1 11/02/2003 1 11/06/2003 1 11/06/2003 1 11/06/2003 1 11/06/2004 1 11/06/2004 1 11/06/2008 1 11/06/2004 1 11/06/2004 1 18/06/2009 1 18/07/2004 1 18/07/2004 1 18/07/2004 1 18/07/2004 1 18/07/2004 1 10/11/2005 1 18/07/2008 1 18/07/2008 1 18/07/2008 1 18/07/2008 1 18/07/2009 1 18/06/2009 1 18/06/2009 1 18/06/2009 1 18/06/2009 1 18/06/2009 1 18/06/2010 1 15/06/2010 1 15/06/2010 1 16/06/2011 1 16/06/2011 1 14/06/2011 1 14/06/2011 1 14/01/2012 1 12/04/2012 1 12/04/2012 1 12/04/2012 1 11/09/2012 1	175.94	163.60	179.82	163.60	182.75	176.79	
8/11/2001 1 15/11/2001 1 15/11/2001 1 15/11/2001 1 17/12/2001 1 17/12/2001 1 17/12/2001 1 17/12/2001 1 17/12/2001 1 17/12/2001 1 17/12/2001 1 11/01/2002 1 18/01/2002 1 18/01/2002 1 18/01/2002 1 11/02/2002 1 11/02/2002 1 11/02/2002 1 11/02/2002 1 11/02/2002 1 11/02/2002 1 11/02/2002 1 11/02/2002 1 11/02/2002 1 11/02/2002 1 11/02/2002 1 11/02/2002 1 11/02/2002 1 11/02/2002 1 11/02/2002 1 11/02/2003 1 11/02/2003 1 11/02/2003 1 11/02/2003 1 11/02/2004 1 11/02/2004 1 11/02/2004 1 13/01/2008 1 18/07/2008 1 18/07/2008 1 18/07/2008 1 18/07/2008 1 18/07/2009 1 18/06/2009 1 18/06/2009 1 18/06/2009 1 18/06/2009 1 18/06/2009 1 18/06/2009 1 18/06/2009 1 18/06/2009 1 18/06/2009 1 18/06/2009 1 18/06/2009 1 15/06/2010 1 15/06/2011 1 10/03/2011 1 14/02/2011 1 14/02/2011 1 14/02/2012 1 12/04/2012 1 10/05/2012 1 19/07/2012 1	175.95	163.66	179.82	163.61	182.79	176.80	
15/11/2001 1 22/11/2001 1 23/11/2001 1 27/12/2001 1 20/12/2001 1 20/12/2001 1 20/12/2001 1 20/12/2001 1 20/12/2001 1 20/12/2001 1 21/02/2002 1 25/01/2002 1 25/01/2002 1 26/02/2002 1 28/02/2002 1 28/02/2002 1 28/02/2002 1 28/02/2002 1 28/02/2002 1 28/02/2003 1 27/06/2003 1 27/06/2003 1 27/06/2003 1 27/06/2003 1 27/06/2003 1 27/06/2003 1 27/06/2003 1 27/06/2003 1 27/06/2003 1 27/06/2003 1 27/06/2003 1 27/06/2003 1 27/06/2003 1 27/06/2003 1 27/06/2003 1 27/06/2003 1 27/06/2004 1 21/07/2005 1 20/07/2011 1 20/07/2011 1 21/07/2011 1 21/07/2011 1 21/07/2012 1 21/07/2012 1 21/07/2012 1 21/07/2012 1	175.93	163.99	179.75	163.55	182.77	176.74	
22/11/2001 1 30/11/2001 1 30/11/2001 1 1/1/2001 1 1/1/2001 1 1/1/2001 1 1/1/2001 1 1/1/2001 1 1/1/2002 1 1/1/2002 1 1/1/2002 1 1/1/2/2002 1 1/1/2/2002 1 1/1/2/2002 1 1/1/2/2002 1 1/1/2/2002 1 1/1/2/2002 1 1/1/2/2002 1 1/1/2/2002 1 1/1/2/2002 1 1/1/2/2003 1 1/1/2/2003 1 1/1/2/2003 1 1/1/2/2003 1 1/1/2/2003 1 1/1/2/2003 1 1/1/2/2003 1 1/1/2/2003 1 1/1/2/2003 1 1/1/2/2003 1 1/1/1/2003 1 1/1/1/2003 1 1/1/1/2003 1 1/1/1/2003 1 1/1/1/2003 1 1/1/1/2004 1 1/1/2/2004 1 1/1/2/2004 1 1/1/2/2004 1 1/1/2/2004 1 1/1/2/2004 1 1/1/2/2004 1 1/1/2/2009 1 1/1/2/2008 1 1/1/2/2009 1 1/2/2/2011 1 1/2/2/2011 1 1/2/2/2/2012 1 1/2/2/2/2012 1 1/2/2/2/2012 1	175.93	163.92	179.72	163.53	182.76	176.71	
30/11/2001 1 7/12/2001 1 7/12/2001 1 7/12/2001 1 1 20/12/2001 1 11/01/2002 1 18/01/2002 1 18/01/2002 1 18/01/2002 1 1/02/2002 1 1/02/2002 1 1/02/2002 1 1/02/2002 1 1/02/2002 1 1/02/2002 1 1/02/2002 1 18/01/2003 1 16/10/2003 1 16/10/2003 1 16/10/2003 1 16/10/2003 1 17/11/2003 1 17/11/2003 1 17/11/2003 1 17/11/2003 1 17/11/2003 1 17/11/2003 1 17/11/2003 1 17/11/2003 1 17/11/2003 1 17/11/2004 1 18/05/2004 1 18/05/2004 1 18/05/2004 1 18/05/2004 1 18/05/2004 1 18/05/2004 1 18/05/2004 1 18/05/2004 1 18/05/2004 1 13/11/2004 1 13/11/2004 1 13/11/2005 1 18/05/2004 1 13/11/2005 1 18/05/2004 1 11/03/2004 1 13/11/2005 1 13/11/2005 1 13/11/2009 1 18/05/2001 1 14/05/2001 1	175.93	163.95	179.70	163.57	182.73	176.69	
7/12/2001 1 7/12/2001 1 1/01/2001 1 1/01/2002 1 1/01/2002 1 1/02/2002 1 1/02/2002 1 1/02/2002 1 1/02/2002 1 1/02/2002 1 1/02/2002 1 1/02/2002 1 1/02/2002 1 1/02/2002 1 1/02/2002 1 1/06/2003 1 1/06/2003 1 1/06/2003 1 1/07/2003 1 1/07/2003 1 1/07/2003 1 1/07/2003 1 1/07/2003 1 1/07/2003 1 1/07/2003 1 1/07/2003 1 1/07/2003 1 1/07/2003 1 1/07/2003 1 1/07/2003 1 1/07/2003 1 1/07/2004 1 1/07/2004 1 1/07/2004 1 1/07/2004 1 1/07/2004 1 1/07/2004 1 1/07/2004 1 1/07/2004 1 1/07/2004 1 1/07/2009 1	175.98	164.00	179.74	163.50	182.78	176.70	
20/12/2001 1 11/01/2002 1 11/01/2002 1 11/01/2002 1 11/02/2002 1 11/02/2002 1 11/02/2002 1 11/02/2002 1 11/02/2002 1 11/02/2002 1 11/06/2002 1 16/10/2002 1 16/10/2003 1 16/10/2003 1 11/09/2003 1 11/09/2003 1 11/09/2003 1 11/09/2003 1 11/09/2004 1 12/07/2004 1 13/07/2004 1 13/07/2004 1 13/07/2004 1 13/07/2004 1 13/07/2004 1 13/07/2004 1 13/07/2004 1 13/07/2004 1 13/07/2004 1 13/07/2004 1 13/07/2004 1 13/07/2004 1 13/07/2004 1 13/07/2004 1 13/07/2004 1 13/07/2004 1 13/07/2008 1 18/07/2009 1 18/07/2008 1 18/07/2009 1 18/08/2009 1 18/08/2009 1 18/08/2009 1 18/08/2009 1 18/08/2009 1 18/08/2009 1 18/08/2009 1 18/08/2009 1 18/08/2009 1 18/08/2009 1 18/08/2009 1 18/08/2009 1 18/08/2009 1 18/08/2009 1 18/08/2010 1 15/06/2011 1 14/03/2011 1 14/03/2011 1 14/07/2011 1 14/07/2012 1 14/07/2012 1 10/05/2012 1 10/05/2012 1	176.03	163.89	179.74	163.44	182.77	176.71	
11/01/2002 1 18/01/2002 1 18/01/2002 1 18/01/2002 1 11/02/2002 1 11/02/2002 1 11/02/2002 1 11/02/2002 1 11/02/2002 1 11/02/2002 1 16/10/2002 1 16/10/2003 1 16/10/2003 1 16/10/2003 1 11/09/2003 1 11/09/2003 1 11/09/2003 1 11/09/2003 1 11/09/2003 1 11/09/2004 1 11/09/2004 1 19/05/2004 1 19/05/2004 1 19/05/2004 1 18/07/2008 1 18/07/2008 1 18/07/2008 1 18/07/2008 1 18/07/2009 1 18/08/2010 1 15/08/2011 1 14/08/2011 1 14/08/2011 1 14/08/2011 1 14/08/2011 1 14/09/2011 1 14/09/2011 1 14/09/2011 1 14/09/2011 1 14/09/2012 1 19/07/2012 1	176.00	163.79	179.94	163.58	182.79	176.65	
18/01/2002 1 1/02/2002 1 1/02/2002 1 1/02/2002 1 1/02/2002 1 1/02/2002 1 1/02/2002 1 1/02/2002 1 1/02/2002 1 1/02/2002 1 1/02/2002 1 1/02/2002 1 1/02/2002 1 1/02/2002 1 1/02/2002 1 1/02/2002 1 1/02/2003 1 1/02/2003 1 1/02/2003 1 1/02/2003 1 1/02/2004 1 1/02/2004 1 1/02/2004 1 1/02/2004 1 1/02/2004 1 1/02/2004 1 1/02/2004 1 1/02/2004 1 1/02/2004 1 1/02/2004 1 1/02/2004 1 1/02/2004 1 1/02/2004 1 1/02/2004 1 1/02/2004 1 1/02/2004 1 1/02/2009 1 1/02/	176.01	163.66	179.63	163.06	182.70	176.67	
25/01/2002 1 1/02/2002 1 1/02/2002 1 1/02/2002 1 1/02/2002 1 1/02/2002 1 1/02/2002 1 1/06/2002 1 1/06/2002 1 1/06/2003 1 1/06/2003 1 1/06/2003 1 1/1/2003 1 1/1/2003 1 1/1/2003 1 1/1/2003 1 1/1/2003 1 1/1/2003 1 1/1/2003 1 1/1/2003 1 1/1/2003 1 1/1/2003 1 1/1/2003 1 1/1/2003 1 1/1/2003 1 1/1/2003 1 1/1/2000 1 1/06/2004 1 1/06/2004 1 1/06/2004 1 1/06/2009 1 1/07/2008 1 1/07/2008 1 1/07/2008 1 1/07/2008 1 1/07/2008 1 1/07/2008 1 1/07/2008 1 1/07/2008 1 1/07/2008 1 1/07/2008 1 1/07/2009 1	176.00 175.99	163.47 163.46	179.48 179.47	163.03 163.03	182.56 182.54	176.61 176.62	
1/02/2002 1 11/02/2002 1 11/02/2002 1 11/02/2002 1 12/02/2002 1 11/06/2002 1 11/06/2002 1 11/06/2002 1 11/06/2002 1 16/10/2002 1 16/10/2002 1 13/07/2003 1 11/09/2003 1 11/09/2003 1 11/09/2003 1 11/09/2004 1 19/05/2004 1 19/05/2004 1 19/05/2004 1 19/05/2004 1 19/05/2004 1 19/05/2004 1 19/05/2004 1 19/05/2004 1 19/05/2004 1 19/05/2004 1 19/05/2004 1 19/05/2004 1 18/07/2008 1 18/07/2008 1 18/07/2008 1 18/07/2008 1 18/07/2008 1 18/07/2009 1 18/07/2008 1 18/07/2009 1 18/06/2009 1 18/06/2009 1 18/06/2009 1 18/06/2009 1 18/06/2009 1 18/06/2009 1 18/06/2010 1 15/06/2010 1 15/06/2010 1 15/06/2011 1 14/03/2011 1 14/03/2011 1 14/03/2011 1 14/05/2011 1 14/05/2011 1 14/05/2011 1 14/07/2012 1 12/04/2012 1 10/05/2012 1 19/07/2012 1	175.99	163.42	179.47	163.37	182.44	176.50	
11/02/2002 1 20/02/2002 1 20/02/2002 1 11/06/2002 1 11/06/2002 1 16/10/2002 1 16/10/2002 1 16/10/2002 1 16/10/2002 1 16/10/2003 1 19/07/2003 1 11/09/2003 1 11/09/2003 1 11/09/2003 1 11/09/2004 1 11/05/2004 1 19/05/2004 1 19/05/2004 1 19/05/2004 1 19/05/2004 1 19/05/2004 1 19/05/2004 1 19/05/2004 1 18/05/2004 1 18/07/2008 1 18/07/2008 1 18/07/2008 1 18/07/2008 1 18/07/2008 1 18/07/2008 1 18/06/2009 1	175.97	163.41	179.29	163.02	182.41	176.46	
20/02/2002 1 28/02/2002 1 18/07/2002 1 16/10/2002 1 16/10/2002 1 16/10/2002 1 16/10/2003 1 16/10/2003 1 11/09/2003 1 11/09/2003 1 11/09/2003 1 11/09/2004 1 11/09/2004 1 12/10/2004 1 13/09/2004 1 13/09/2004 1 13/09/2004 1 10/11/2004 1 13/09/2004 1 10/11/2004 1 13/09/2004 1 10/11/2005 1 20/03/2008 1 18/07/2008 1 18/07/2008 1 18/07/2008 1 18/07/2009 1 18/08	175.94	163.59	179.20	163.43	182.35	176.32	
28/02/2002 1 11/08/2002 1 11/08/2002 1 16/10/2002 1 16/10/2002 1 16/10/2003 1 27/06/2003 1 11/09/2003 1 11/09/2003 1 11/09/2003 1 11/09/2004 1 19/05/2004 1 19/05/2004 1 19/05/2004 1 10/11/2004 1 10/11/2004 1 10/11/2004 1 10/11/2004 1 10/11/2004 1 10/11/2004 1 10/11/2004 1 10/11/2004 1 10/11/2004 1 10/11/2004 1 10/11/2004 1 10/11/2004 1 10/11/2005 1 12/00/2008 1 18/07/2008 1 18/07/2008 1 18/07/2008 1 18/07/2009 1 18/08/2009 1 18/08/2009 1 18/08/2009 1 11/03/2010 1 15/06/2010 1 15/06/2010 1 15/06/2010 1 14/06/2011 1 14/06/2011 1 14/06/2011 1 14/06/2011 1 14/06/2011 1 14/07/2011 1 14/07/2012 1 12/04/2012 1 10/05/2012 1 10/05/2012 1 19/07/2012 1	175.85	163.52	179.17	163.40	182.27	176.29	
11/06/2002 1 16/10/2002 1 16/10/2002 1 16/10/2002 1 16/10/2003 1 17/10/2003 1 11/09/2003 1 11/09/2003 1 11/09/2003 1 11/09/2004 1 19/05/2004 1 19/05/2004 1 19/05/2004 1 19/05/2004 1 19/05/2004 1 13/05/2004 1 13/05/2004 1 13/05/2004 1 13/05/2004 1 13/05/2004 1 13/05/2004 1 13/05/2004 1 13/05/2004 1 13/05/2004 1 13/05/2004 1 13/05/2008 1 18/07/2008 1 18/07/2008 1 18/07/2008 1 18/07/2008 1 18/06/2009 1 18/06/2009 1 18/06/2009 1 18/06/2009 1 18/06/2010 1 15/06/2010 1 15/06/2010 1 15/06/2010 1 15/06/2010 1 15/06/2010 1 14/05/2011 1	175.81	163.32	179.11	163.08	182.14	176.17	
30/01/2003 1 27/06/2003 1 17/09/2003 1 11/09/2003 1 11/09/2003 1 11/1/2003 1 11/1/2003 1 1/1/1/2003 1 1/1/1/2004 1 18/05/2004 1 10/11/2004 1 10/11/2004 1 13/09/2004 1 10/11/2004 1 13/09/2004 1 10/11/2005 1 20/03/2008 1 18/07/2008 1 18/07/2008 1 18/07/2008 1 18/07/2008 1 18/07/2009 1 18/08/2009 1 18/08/2009 1 18/08/2009 1 18/08/2009 1 18/08/2009 1 18/08/2009 1 18/08/2009 1 18/08/2009 1 18/08/2009 1 18/08/2009 1 18/08/2009 1 18/08/2009 1 18/08/2011 1 11/03/2011 1 14/08/2011 1 14/08/2011 1 14/08/2011 1 14/08/2011 1 14/12/2011 1 14/12/2011 1 14/12/2012 1 12/04/2012 1 10/05/2012 1 10/05/2012 1 10/05/2012 1	175.61	163.13	178.41	162.54	180.94	#N/A	
27/06/2003 1 3/07/2003 1 11/09/2003 1 11/09/2003 1 11/09/2003 1 11/09/2003 1 11/09/2003 1 11/09/2004 1 19/05/2004 1 19/05/2004 1 10/11/2004 1 10/11/2005 1 10/11/2005 1 10/11/2006 1 10/11/2008 1 18/07/2008 1 18/07/2008 1 18/07/2008 1 18/07/2008 1 18/07/2008 1 18/07/2009 1 18/08/2009 1 18/08/2009 1 18/08/2009 1 18/08/2009 1 11/03/2010 1 15/06/2010 1 15/06/2010 1 15/06/2011 1 14/06/2011 1 14/06/2011 1 14/06/2011 1 14/06/2011 1 14/07/2011 1 14/07/2012 1 12/04/2012 1 12/04/2012 1 12/04/2012 1 10/05/2012 1	175.33	163.32	177.60	163.20	179.77	175.02	
9/07/2003 1 11/09/2003 1 11/09/2003 1 11/19/2003 1 11/19/2003 1 11/19/2004 1 19/05/2004 1 19/05/2004 1 19/05/2004 1 13/05/2004 1 13/09/2004 1 13/09/2004 1 13/01/2005 1 18/07/2008 1 18/07/2008 1 18/07/2008 1 18/07/2008 1 18/07/2008 1 18/07/2008 1 18/06/2009 1 18/08/2009 1 18/08/2009 1 18/08/2009 1 11/103/2010 1 15/06/2010 1 15/06/2010 1 15/06/2010 1 16/06/2011 1 14/08/2011 1 14/08/2011 1 14/09/2011 1 14/09/2011 1 14/09/2011 1 14/09/2011 1 14/09/2012 1 12/04/2012 1 10/05/2012 1 10/05/2012 1 10/05/2012 1	175.02	162.79	176.81	162.14	178.77	174.59	
11/09/2003 1 1/1/12003 3 1/1/12003 3 1/1/12003 3 1/1/12003 3 1/1/12003 3 1/1/12004 1 1/1/12004 1 1/1/12004 1 1/1/12005 1 1/1/12005 1 1/1/12008 1 1/1/12008 1 1/1/12008 1 1/1/12008 1 1/1/12009 1 1/1/1/12009 1 1/1/1/12009 1 1/1/1/12009 1 1/1/1/12009 1 1/1/1/1/1/1/1/1/1/1/1/1/1/1/1/1/1/1/1	174.54	163.06	175.75	162.65	177.55	174.06	
1/11/2003 27/02/2004 1 27/02/2004 1 19/05/2004 1 3/09/2004 1 3/09/2004 1 3/09/2004 1 10/11/2004 1 13/01/2005 1 13/01/2008 1 18/07/2008 1 18/07/2008 1 18/07/2008 1 18/07/2008 1 18/07/2008 1 18/07/2009 1 18/08/2009 1 18/08/2009 1 18/08/2009 1 13/12/2009 1 13/12/2009 1 13/12/2009 1 14/03/2011 1 15/06/2010 1 15/06/2011 1 14/08/2011 1 14/08/2011 1 14/08/2011 1 14/08/2011 1 14/08/2011 1 14/09/2011 1 14/12/2011 1 14/12/2011 1 14/12/2011 1 14/01/2012 1 29/02/2012 1 12/04/2012 1 10/05/2012 1 10/05/2012 1 10/05/2012 1 10/05/2012 1 10/05/2012 1 10/05/2012 1 1	174.44	163.08	175.54	162.44	177.44	174.00	
27/02/2004 1 19/05/2004 1 19/05/2004 1 19/05/2004 1 10/17/2004 1 10/17/2004 1 10/11/2004 1 10/11/2005 1 10/17/2008 1 18/07/2008 1 18/07/2008 1 29/09/2008 1 29/09/2008 1 20/12/2008 1 18/06/2009 1 18/06/2009 1 18/08/2009 1 18/08/2009 1 18/08/2009 1 11/03/2010 1 15/06/2010 1 15/06/2010 1 16/06/2011 1 14/06/2011 1 14/06/2011 1 14/06/2011 1 14/07/2011 1 14/07/2011 1 14/07/2011 1 14/07/2012 1 12/04/2012 1 10/05/2012 1 10/05/2012 1 10/05/2012 1	174.77	163.40	175.28	162.71	177.06	174.04	
19/05/2004 1 21/07/2004 1 3/09/2004 1 13/09/2004 1 13/09/2004 1 13/01/2005 1 18/07/2008 1 18/07/2008 1 18/07/2008 1 22/12/2008 1 22/12/2008 1 22/12/2008 1 18/06/2009 1 18/06/2009 1 18/06/2009 1 18/06/2009 1 18/06/2009 1 18/06/2009 1 18/08/2010 1 15/06/2010 1 15/06/2010 1 15/06/2010 1 14/03/2011 1 14/03/2011 1 14/03/2011 1 14/03/2011 1 14/01/2011 1 14/01/2011 1 14/01/2012 1 12/90/2012 1 19/07/2012 1	#N/A	162.93	175.06	162.87	177.10	176.52	
21/07/2004 1 3/09/2004 1 1/07/2004 1 1/07/2004 1 1/07/2008 1 1/07/2008 1 1/07/2008 1 1/07/2008 1 1/07/2008 1 1/07/2008 1 1/07/2008 1 1/07/2008 1 1/07/2008 1 1/07/2008 1 1/07/2008 1 1/07/2009 1 1/07/	174.64 174.51	162.37 162.98	175.51 175.90	162.66 162.76	177.99 178.74	175.87 175.01	
3/09/2004 1 10/11/2004 1 13/01/2005 1 13/01/2005 1 18/07/2008 1 18/07/2008 1 18/07/2008 1 29/09/2008 1 29/09/2009 1 18/06/2009 1 18/06/2009 1 18/06/2009 1 11/03/2010 1 15/06/2010 1 15/06/2010 1 15/06/2010 1 14/03/2011 1	175.00	163.55	175.90	162.76	178.85	175.01	
10/11/2004 1 13/01/2005 1 13/01/2005 1 13/01/2005 1 18/07/2008 1 18/07/2008 1 18/07/2008 1 18/08/2009 1 18/08/2009 1 18/08/2009 1 11/03/2010 1 15/06/2010 1 15/06/2010 1 14/08/2010 1 14/08/2011 1 14/09/2012 1 14/09/2012 1 19/07/2012 1	175.22	163.70	176.72	163.11	180.55	176.44	
13/01/2005 1 20/03/2008 1 18/07/2008 2 18/07/2008 1 18/07/2008 1 22/9/09/2008 1 22/12/2008 1 18/06/2009 1 18/06/2009 1 18/08/2009 1 13/12/2009 1 13/12/2009 1 13/12/2009 1 13/12/2009 1 13/12/2009 1 13/12/2009 1 11/03/2010 1 15/06/2010 1 15/06/2010 1 16/06/2011 1 14/06/2011 1 14/06/2011 1 14/01/2012 1 14/12/2011 1 14/12/2011 1 14/12/2011 1 14/12/2012 1 12/04/2012 1 10/05/2012 1 19/07/2012 1	176.32	163.60	179.57	163.32	187.29	179.90	
20/03/2008 1 18/07/2008 1 18/07/2008 1 18/07/2008 1 22/12/2008 1 1 8/08/2009 1 18/08/2009 1 18/08/2009 1 13/02/2009 1 13/02/2009 1 13/02/2009 1 13/02/2009 1 13/02/2009 1 14/03/2010 1 15/06/2010 1 15/06/2010 1 14/03/2011 1 14/03/2011 1 14/06/2011 1 14/06/2011 1 14/01/2012 1 14/01/2012 1 12/04/2012 1 12/04/2012 1 10/05/2012 1 19/07/2012 1	177.30	163.49	181.33	162.89	188.74	179.78	
29/09/2008 1 20/09/2008 1 20/12/2008 1 20/04/2009 1 18/08/2009 1 18/08/2009 1 18/08/2009 1 11/03/2010 1 15/08/2010 1 15/08/2010 1 15/08/2010 1 14/03/2011 1 14/08/2011 1 14/08/2011 1 14/08/2011 1 14/08/2011 1 14/08/2011 1 14/08/2011 1 14/08/2011 1 14/08/2011 1 14/08/2011 1 14/08/2011 1 14/08/2011 1 14/08/2011 1 14/08/2011 1 14/08/2011 1 14/08/2011 1 14/08/2011 1 14/08/2011 1 14/08/2011 1 14/08/2011 1 14/09/2012 1 16/09/2012 1 16/09/2012 1 16/09/2012 1 19/07/2012 1	170.70	164.01	174.59	163.46	177.18	172.31	
22/12/2008 1 2/04/2009 1 18/06/2009 1 18/06/2009 1 18/08/2009 1 18/08/2009 1 13/12/2009 1 13/12/2009 1 11/03/2010 1 15/06/2010 1 15/06/2010 1 16/06/2011 1 14/06/2011 1 14/06/2011 1 14/01/2011 1 14/12/2011 1	169.00	164.52	174.04	163.53	176.59	172.35	
2/04/2009 1 18/06/2009 1 18/08/2009 1 18/08/2009 1 13/12/2009 1 13/12/2009 1 11/03/2010 1 15/06/2010 1 3/08/2010 1 16/06/2011 1 1/03/2011 1 14/06/2011 1 14/06/2011 1 14/01/2012 1 29/02/2012 1 12/04/2012 1 10/05/2012 1 19/07/2012 1	171.77	164.62	173.59	163.53	174.92	172.26	
18/06/2009 1 18/08/2009 1 18/08/2009 1 13/12/2009 1 13/12/2009 1 11/03/2010 1 15/06/2010 1 15/06/2010 1 15/06/2010 1 14/03/2011 1 14/03/2011 1 14/06/2011 1 14/06/2011 1 14/01/2012 1 14/01/2012 1 12/04/2012 1 10/05/2012 1 19/07/2012 1	173.10	Bore Destroyed	173.29	Bore Destroyed	175.50	171.81	
18/06/2009 1 18/08/2009 1 18/08/2009 1 13/12/2009 1 13/12/2009 1 11/03/2010 1 15/06/2010 1 15/06/2010 1 15/06/2010 1 14/03/2011 1 14/03/2011 1 14/06/2011 1 14/06/2011 1 14/01/2012 1 14/01/2012 1 12/04/2012 1 10/05/2012 1 19/07/2012 1	173.54	Installation and monitoring of	172.59	Installation and monitoring of	174.14	171.56	
18/08/2009 1 29/09/2009 1 13/12/2009 1 13/12/2009 1 11/03/2010 1 15/06/2010 1 15/06/2010 1 15/06/2010 1 14/03/2011 1 14/03/2011 1 14/06/2011 1 14/01/2011 1 14/01/2011 1 14/01/2012 1 12/04/2012 1 12/04/2012 1 19/07/2012 1		MB2a commences		MB4a commences			
29/09/2009 1 13/12/2009 1 13/12/2009 1 11/03/2010 1 15/06/2010 1 15/06/2010 1 3/08/2010 1 16/06/2010 1 1/03/2011 1 1/03/2011 1 14/06/2011 1 14/06/2011 1 14/01/2012 1 29/02/2012 1 12/04/2012 1 19/07/2012 1 19/07/2012 1	174.04	178.60	172.99	177.00	174.84	171.56	
13/12/2009 1 11/03/2010 1 15/06/2010 1 15/06/2010 1 25/11/2010 1 26/01/2011 1 1/03/2011 1 14/06/2011 1 14/12/2011 1 14/12/2011 1 14/12/2011 1 14/12/2012 1 12/9/02/2012 1 10/05/2012 1 10/05/2012 1 19/07/2012 1	174.94	178.60	173.09	177.70	174.84	171.56	
11/03/2010 1 15/06/2010 1 3/08/2010 1 3/08/2010 1 26/01/2011 1 1/03/2011 1 14/06/2011 1 14/06/2011 1 14/12/2011 1 14/12/2011 1 14/01/2012 1 12/9/02/2012 1 10/05/2012 1 9/07/2012 1	175.54 176.10	178.80 178.84	172.99 173.29	178.66 179.00	174.74 174.94	171.46 170.86	
15/06/2010 1 3/08/2010 1 25/11/2010 1 25/11/2010 1 1/03/2011 1 1/03/2011 1 14/06/2011 1 8/09/2011 1 14/12/2011 1 14/12/2011 1 14/01/2012 1 12/04/2012 1 10/05/2012 1 9/07/2012 1	176.10	178.84 179.14	173.29	179.00 179.15	174.94	170.86	
3/08/2010 1 25/11/2010 1 26/01/2011 1 1/03/2011 1 1/03/2011 1 8/09/2011 1 8/09/2011 1 14/12/2011 1 14/12/2011 1 14/02/2012 1 12/04/2012 1 10/05/2012 1 9/07/2012 1	176.19	179.03	173.35	179.13	174.89	171.44	
25/11/2010 1 26/01/2011 1 1/03/2011 1 1/03/2011 1 1/06/2011 1 8/09/2011 1 14/12/2011 1 14/12/2011 1 14/01/2012 1 12/04/2012 1 10/05/2012 1 9/07/2012 1	176.34	179.31	173.51	180.10	175.02	171.43	
26/01/2011 1 1/03/2011 1 1/03/2011 1 14/06/2011 1 18/09/2011 1 14/12/2011 1 14/12/2012 1 12/04/2012 1 10/05/2012 1 10/05/2012 1 9/07/2012 1	177.34	180.57	175.27	181.58	178.79	172.36	
1/03/2011 1 14/06/2011 1 8/09/2011 1 14/12/2011 1 14/12/2011 1 14/01/2012 1 29/02/2012 1 12/04/2012 1 10/05/2012 1 9/07/2012 1	177.24	182.38	178.07	181.30	177.54	173.46	
14/06/2011 1 8/09/2011 1 14/12/2011 1 14/12/2011 1 14/01/2012 1 29/02/2012 1 12/04/2012 1 10/05/2012 1 9/07/2012 1	178.31	180.40	176.49	183.60	182.49	173.92	
14/12/2011 1 14/01/2012 1 29/02/2012 1 12/04/2012 1 10/05/2012 1 9/07/2012 1	178.25	Bore Destroyed	179.91	Bore Destroyed	184.35	174.85	
14/01/2012 1 29/02/2012 1 12/04/2012 1 10/05/2012 1 9/07/2012 1	176.44	#N/A	Bore Destroyed	#N/A	Bore Destroyed	174.76	
29/02/2012 1 12/04/2012 1 10/05/2012 1 9/07/2012 1	173.64	#N/A	#N/A	#N/A	#N/A	#N/A	
12/04/2012 1 10/05/2012 1 9/07/2012 1	173.74	#N/A	#N/A	#N/A	#N/A	176.56	
10/05/2012 1 9/07/2012 1	174.74	#N/A	#N/A	#N/A	#N/A	176.28	
9/07/2012 1	175.44	#N/A	#N/A	#N/A	#N/A	175.81	
	175.34	#N/A	#N/A	#N/A	#N/A	175.66	
3/08/2012 1	174.94	#N/A	#N/A	#N/A	#N/A	175.83	
40/00/0046	172.84	#N/A	#N/A	#N/A	#N/A	175.81	
	174.94 175.04	#N/A #N/A	#N/A #N/A	#N/A #N/A	#N/A #N/A	175.86 175.96	
	175.04	#N/A #N/A	#N/A #N/A	#N/A #N/A	#N/A #N/A	175.96	
	175.19	#N/A #N/A	#N/A #N/A	#N/A #N/A	#N/A #N/A	176.06	
	175.08	#N/A #N/A	#N/A #N/A	#N/A #N/A	#N/A #N/A	175.81	
	175.04	#N/A #N/A	#N/A #N/A	#N/A #N/A	#N/A #N/A	176.06	
	174.89	#N/A #N/A	#N/A #N/A	#N/A #N/A	#N/A #N/A	175.81	
5/08/2013 1		#N/A #N/A	#N/A #N/A	#N/A #N/A	#N/A #N/A	177.91	

Table 2- Historic Groundwater Elevation Monitoring Data Mt Shamrock Quarry, Pakenham

Date MB01 (Werribee)- Relative Water Level mAHD		MB02, MB2a, MB2b, Mb2c (Werribee)- Relative Water Level mAHD	MB03, MB3b (Werribee) - Relative Water Level mAHD	MB04, MB4a, MB4b, MB4c (Older Volcanics)- Relative Water Level mAHD	MB05, MB05b (Older Volcanics)- Relative Water Level mAHD	MB06 (Older Volcanics)- Relative Water Level mAHD	
7/10/2013	175.04	#N/A	#N/A	#N/A	#N/A	175.81	
12/11/2013	172.47	#N/A	#N/A	#N/A	#N/A	177.41	
10/12/2013	174.29	#N/A #N/A #N/A		#N/A	175.44		
13/01/2014	175.04	#N/A	#N/A	#N/A	#N/A	175.91	
11/02/2014	175.04	#N/A	#N/A	#N/A	#N/A	178.11	
10/03/2014	176.04	#N/A	#N/A	#N/A	#N/A	176.96	
8/04/2014	174.04	#N/A	#N/A	#N/A	#N/A	175.32	
15/05/2014	174.39	#N/A	#N/A	#N/A	#N/A	175.46	
10/06/2014	175.04	Installation and monitoring of MB2b commences	Installation and monitoring of MB3b commences	Installation and monitoring of MB4b commences	Installation and monitoring of MB5b commences	176.23	
19/02/2015	No access	No access	170.92	No access	171.28	No access	
28/03/2015	172.51	173.15	170.61	173.09	170.98	174.88	
25/05/2015	172.52	173.29	170.17	173.08	170.52	174.34	
23/06/2015	172.69	173.29	170.20	173.37	170.56	174.30	
23/07/2015	172.46	173.29	170.08	173.21	170.42	174.12	
31/08/2015	172.25	173.45	169.92	173.26	170.26	173.84	
29/09/2015	172.12	173.48	169.98	173.32	170.32	173.77	
30/10/2015	171.86	173.30	170.04	173.20	170.39	173.71	
27/11/2015	171.56	173.21	169.92	173.11	170.26	173.59	
17/12/2015	171.47	173.10	169.87	173.03	170.22	173.53	
26/02/2016	173.07	172.70	169.46	172.85	169.78	173.20	
17/06/2016	170.98	173.24	169.22	Dry, bore damaged (potentially error in location)	169.54	172.87	
28/09/2016	171.00	173.24	170.36	172.66	170.79	172.92	
15/12/2016	171.06	177.36	170.78	172.28	171.21	173.50	
16/01/2017		Bore decomissioned and replaced with MB02C		Bore decomissioned and replaced with MB04C			
8/05/2017	171.70	172.08	170.10	171.96	170.50	173.38	
9/08/2017	171.58	171.62	170.24	171.46	170.69	172.99	
9/10/2017	171.33	171.52	170.92	171.26	171.44	171.84	
8/12/2017	171.11	171.18	170.69	170.97	171.16	172.70	
12/04/2018	170.62	171.32	170.26	170.82	170.70	172.45	
3/07/2018	169.875	171.1	170.92	170.89	171.515	172.2	
9/10/2018	169.717	171.165	171.71	170.99	172.313	172.035	
8/01/2019	169.617	171.235	172.03	171.00	172.565	171.898	
5/04/2019	169.187	170.385	170.39	170.30	170.818	171.755	
18/07/2019	168.769	170.635	171.58	170.70	172.139	171.712	
16/12/2019	169.165	171.686	172.52	171.81	173.042	172.047	
31/03/2020	169.23	171.675	172.544	171.94	173.075	172.198	
14/08/2020	169.651	172.457	172.012	172.90	172.466	173.007	
24/09/2020	169.5 172.3		172.2	172.84	172.59	173.02	
30/10/2020			172.81 173.24		173.28	174.57	
6/11/2020	169.965	172.646	172.986	173.22	173.534	174.688	
21/12/2020	170.04	172.36	172.54	172.79	172.99	175.23	

#NA No gauging data available

RL mAHD estimated from client provided GPS data

Notes on gauging: Groundwater level gauging was not undertaken between May 2005- January 2008; All bores inside the pit were submerged between June 2011 and February 2012;

Bores MB02a and MB04b were not surveyed to relative levels, and therefore relative elevations from gauging data measured between June 2009- March 2011 is based on the TOC elevation collected by handheld GPS.

A blockage in MB04a at 6.2mbgl was identified in August 2009, not long after replacement. This is inferred to have impacted the gauging data collected between August 2009-

and of 2011, when the bore was removed in the stripping campaign;
The PVC of bores MB02b and MB04b were extended during placement of overburden in mid-2016 by around 12 metres, however were damaged during the extension process and not re-surveyed, hence relative levels are estimates only for this period. Relative levels for the extended PVC (from June 2016) were based on client information and not on bore hole survey data.

Table 3- Annual Rainfall Dandenong (Station 086224)

Monthly totals (mm)

	otals (mm)	ı	ı	ı	1	1	1		1				
Year	Jan	Feb	Mar	Apr	May	Jun	Jul	Aug	Sep	Oct	Nov	Dec	Annual
1960	null	null	null	null	null	null	null	null	null	60.2	138.4	13.2	null
1961	32.6	42.3	48.4	91.4	72.3	80.5	74.9	106.8	41.3	55.1	26.6	44.5	716.7
1962	54	41.4	21.4	30.2	143.4	75.4	69	94.4	69	106.1	24.8	52.3	781.4
1963	157.6	38.6	47	13.5	91.9	63.1	87.8	66.3	95.1	79.1	38	23.8	801.8
1964	11	112.5	41.4	83.9	76	55.6	90.2	81.9	108.1	111.7	55.6	125.6	953.5
1965	20.3	3	42.1	128.4	58.4	16.9	98.4	87.2	42.9	28.5	74.5		
1966		null											
1967		null	27.7	29	56.9	56.9	38.6		81.4	22.9	45.2		
1968	26.7	4.9	18.7	114.5	131.7	83.5	68.2	64.2	47.9	64.8	71.3	72.6	
													739
1969	37.5	104.1	65	33.2	120	20	65.7	56.1	93.6	24.9	51.8	67.1	
1970	101.9	16.5	153.8	107.5	126	58.4	62.2	123.4	56.2	58.4	72.2	109.7	1046.2
1971	56	63.2	26.4	83.8	139.8	84.8	41.7	53.4	64.4	133.7	116.9		943.3
1972	52.3	172.2	14	92.6	52	17.3	64.8	60.8	49.3		null	null	null
1973	57.2	198.7	101.1	44.7	74.1	73.2	44.6	76.7	54	98.1	60.2	56.1	938.7
1974	54.2	27	68.8	119	149.6	16.9	97.2	94.8	83.7	74.4	35	76.7	897.3
1975	41.2	10.6	55.6	31.6	63.6	54.4	67.6	116.9	109.8	143.4	60.4	47	802.1
1976	26.6	9.3	51.8	37	27.4	43.6	22.1	71.4	85.9	66	89.2	69.4	599.7
1977	46	57.3	22.4	88.2	89	135	80	41.7	49.6	41	38.5	24.8	713.5
1978	43.4	86.4	45.4	56	86.3	28.1	94.8	101.7	90	63.4	113.6	131.3	940.4
1979	53	47.6	26.2	52.2	92.6	50	30.2	84.6	96.7	105.9	27.8	23.9	
1980	46	8.2	14.7	88.1	52.8	71.6	64.8	54.2	36	116.8	48.6	47.6	
1981	44.6	17.2	63.8	55.6	93.8	91	95.4	101.8	28.4	61.8	84.2	44	781.6
1982	59.2	17.2	52.2	74.2	73.8	56.3	28.8	24.9	49.8	42.2	12	46	533.4
1983										92.8			
	48.8	3.6	39.6	46.4	72	75.4	67	74.6	93.6		107.4	24	745.2
1984	54	38.2	89.4	50.4	28	41.2	63.2	80.2	130	57.6	63.8	48.2	744.2
1985	17.6	6.6	42	83	58.4	69.8	75.4	82.1	36.8	105	73.4	113.6	
1986	35.9	19	13.2	66	90.6	53	106.8	53.2	52	81.4	27.4	74.2	672.7
1987	49.6	45.8	68	34.4	76.6	76.2	88.6	34	45.8	47.4	52.8	72	691.2
1988	61.6	16.8	28.6	28.4	78.2	83.8	77.8	58.6	70.8	39.8	111	77.4	732.8
1989	45.7	11.8	78.8	91.6	64.6	87.9	70.4	72.3	66	120.4	28.8	37.3	775.6
1990	0.8	65.3	24.3	80	23.8	68.2	94.4	79.6	62.8	90	61.4	26.1	676.7
1991	131.7	0.6	33	43.9	28.3	141	97.2	79.6	100.5	21.3	33	79	789.1
1992	33	27.4	55.5	64.5	86.8	53.2	44.1	64.5	140.6	92.1	122.4	92.8	876.9
1993	120.8	99.7	42.8	22.1	39.2	81	54.4	76.5	153.1	107.2	91.1	160.4	1048.3
1994	52.9	108.1		46	41.3	48.8	18.6		73.2	35.2	65.7	10.8	
1995	94.2	21.6	93.2	118.3	93.2	101	96.8	60.8	49.6	84		47.5	
1996	98.8	89.2	null										
2002	51.2	81.8	26	60.6	70.6	62.6	39.8		63.8	47.8	28.8		613.4
		31.2	70	110.2	45.8			40.2			28.8	34.2	
2003	33					38.4	117.4		59.2	104.4			
2004	42.2	22	22.6	50.4	51.2	129.8	58.4	91.4	96	57.2	163	45.4	829.6
2005	30.2	171.8	23.6	34.2	26.6	47	45.6	93	79.8	52	92.2	88	784
2006	59.6	90.2	26.2	108	58.6	18.2	43.8	47.4	31.8	17.4	43	58.6	
2007	34	11.6	50.8	21.6	62.6	62.6	91.8	40	50.6	29.6	76.6		
2008	17.4	31.6	27.4	33	60.4	45	66.6	76.2	31.6	26.2	90.6	81.4	587.4
2009	4.6	2.2	51.2	79.4	16.4	36.4	78.8	69	113.2	59	113.4	45.4	669
2010	40.4	27.2	90.8	61.4	65.8	107.6	41.8	101.8	63.6	147	121.4	98.2	967
2011	113.8	205.4	61	77.6	99.1	49.6	69.8	32.6	94.9	91.1	134.8	78.3	1108
2012	45.2	69.8	76.6	107	110.8	135.6		64.8	73.2	62.1	58.4	57.4	937.9
2013	5.6	73	71.4	22.2	68	116		95.4	79.1	78.3	106.6		
2014	27.2	24.4	26	97.3		101.7	59.2		60.4	59.2	73.4	49.8	
2015	51.6	43	41.4	62.6		32.6	85.4		48	20.4	50.4	42	
2016	71	13.4	32.2	69		88.4	95.6		86	107.2	63.2		
2017		92.2					30.2						
	28		60	119.8		35			48.4	54.8			
2018	86.2	7.5	29	21.8		71.6			41	54.8			756.1
2019	13.4	22.6	45.6	23.6		83.4	81		75.6	56.6		17.4	
2020	113.6	123.4	78.6	192.2	72.8	55	62.4	97.2	80.4	115	76.6		1067.2

Italics- data not verified Data from daily rainfall records

Table 4- Historic Field Parameters Recorded at Spring Locations Pakenham Quarry

Spring Number	Date	Electrical Conductivity	рН	Redox Potential	Dissolved Oxygen	Temperature	TDS*	Observations
		μS/cm		mV	mg/L	°C	mg/L	
SP01	13-Feb-01	905	7.53	193	-	22.9	588	
	6-Apr-01	1013	6.65	240	1.03	18.4	658	
	7-May-01	1079	7.21	215	5.67	17.2	701	
	15-Jun-01	886	8.21	151	7.11	16.1	576	
	11-Jul-01	994	7.31	194	**	15.8	646	
	13-Aug-01	1104	7.25	189	8.07	17.0	718	
	17-Sep-01	958	7.16	203	5.91	17.0	623	
	4-Oct-01 20-Nov-01	1048	7.17	230		16.0	681	
	17-Dec-01	721 1025	7.06 7.17	320 190	6.07 9.78	16.1 18.8	469 666	
	22-Feb-02	1025	7.17	173	5.28	22.7	685	
	12-Jun-02	946	6.88	8	4.68	14.7	615	
	30-Jan-03	1260	7.21	43	5.98	19.7	819	
	27-Jun-03	1127	7.08	208	6.10	10.6	733	
	21-Jul-04	988	7.57	305	**	12.1	642	
	12-Mar-09	1140	7.11	-	-	-	741	Main irrigation spring, flow ~1.2L/min, sampled from tank inlet
	25-Jun-10	1076	7.80	-	-	-	699	Parameters gauged at source, flow ~3 L/min
	28-Mar-12	1049	***	-	-	19.3	682	
	25-Jun-13	947	7.58	79.9	10.39	14.4	616	
	15-May-14	1043	7.60	18	9.3	15.8	678	Clear, moderate flow
	26-Feb-16	1674	6.42	105	0.25	16.6	1088	Clear, water flow into tank ~4L/s. Wheelie bin where water collects was half fu
								of water
	18-Jan-17	1156	7.99	73	4.33	20.3	751	Clear, no odour. Water is collected in wheelie bin prior to discharge.
	9-Oct-17	1120	6.99	167	6.16	14.9	728	Vegetation in area in very healthy condition, weeds growing over bin lid. Very boggy in area. Water had been extracted from the tank during the morning at therefore it was recharging. Flowing quickly into tank at approximately 250 mL 10 seconds. Water clear with suspended solids.
	3-Jul-18	1470	7.01	197	5.70	12.3	956	Vegetation in area in very healthy condition. Very boggy in area. Flowing from Spring via pipe into tank quickly at approximately 250 mL / 4 seconds.
	8-Jan-19	1323	7.38	73.8	6.15	16.1	860	Grey, no odour, medium turbidity, very overgrown Clear, low turbidity, no odour, moderate flow into tank.
	18-Jul-19 16-Dec-19	1218 1200	7.44 7.54	71 37.2	7.15 7.37	12.9 15.3	792 780	Thick vegetation. Flowing water in bin.
	6-Nov-20	814	7.26	20.1	5.92	14.6	529	Overgrown. Flowing into bin. Sign at spring reads Spring 3.
SP02	13-Feb-01	3240	8.01	166	5.52	20.8	2106	Overgrown: 1 lowing into bin. Sign at spring reads Spring 3.
3102	6-Apr-01	3090	7.24	219	0.00	19.4	2009	
	7-May-01	3030	7.78	187	4.18	13.8	1970	
	15-Jun-01	2450	8.66	130	7.39	14.5	1593	
	11-Jul-01	2510	7.95	166	**	12.5	1632	
	13-Aug-01	2650	8.08	202	7.68	14.2	1723	
	17-Sep-01	2600	8.38	135	8.03	16.4	1690	
	4-Oct-01	2480	7.83	168	**	14.7	1612	
	20-Nov-01	2630	8.32	139	6.14	18.1	1710	
	17-Dec-01	2270	7.07	197	6.87	18.0	1476	
	22-Feb-02	2660	7.04	191	2.02	21.9	1729	
	12-Jun-02	1813	7.41	201	4.59	12.0	1178	
	30-Jan-03	4320	7.15	-40	1.28	21.7	2808	
	27-Jun-03	3230	7.63	183	7.68	10.3	2100	
	21-Jul-04	1829	8.20	311		9.9	1189	
	12-Mar-09	2990	7.56	-	-	-	1944	Low flow, sample taken from grassy pool / dam
	25-Jun-10 28-Mar-12	2209 2342	8.15	-	-	21	1436 1522	Low flow, parameters taken from dam
	25-Jun-13	2029	8.09	106.3	11.09	12.5	1319	
	15-May-14	2140	7.65	39	12.8	12.3	1319	No flow
	•							Clear-brown, strong flow with potential to break through wall. Water fed
	26-Feb-16 18-Jan-17	3130 2456	7.38	199 -18	7.34 2.26	17.8 20.2	2035 1596	through pipes to trough down slope. Organic odour. Large pond; water levels managed to prevent bund from
	9-Oct-17	2405	7.02	52	2.72	15	1563	collapsing. Difficult to locate due to healthy vegetation and thick cover of duckweed on pond surface. Troughs that are fed by the spring are full. Pond is deep, no flo
	3-Jul-18	2290	6.05	243	5.66	7.8	1489	noted as troughs are full. Deep pond with large amount of duckweed. This Spring directly feeds into trough and a tank. The flow downhill into the tank was approx. 250ml / 3 sec
	8-Jan-19	2829	7.19	-107	6.11	17.5	1839	until was reduced the flow to roughly 250ml / 6 sec Black, organic odour, medium-high turbidity, overgrown
	18-Jul-19	2070	7.19	86.8	6.26	8.4	1346	No flow, brown, low turbidity, no odour
	16-Dec-19	2838	7.24	41.6	4.87	15.5	1845	Thick grass. Standing water within grass. No visible flow.
	6-Nov-20	2143	7.19	52	-	13.1	1393	Overgrown. Standing water.
SP03	21-Nov-01	540	6.80	242	0.12	18.2	351	_
	17-Dec-01	696	7.32	177	5.01	17.9	452	
	22-Feb-02	592	7.38	187	2.38	22.6	385	
	12-Jun-02	696	7.55	192	2.42	12.7	452	
	30-Jan-03	758	8.57	153	6.28	20.7	493	
	27-Jun-03	727	6.85	203	7.82	12.3	473	
		713	7.86	295	**	11.9	463	
	21-Jul-04		7.16	-	-	-	584	Low flow, degraded/eroded by cattle, organic material
	12-Mar-09	899			-	-	389	Parameters taken from dam below the discharge point
	12-Mar-09 25-Jun-10	599	7.62	-		44.0	389	T.
	12-Mar-09 25-Jun-10 28-Mar-12	599 599	7.62	-	-	11.3		
	12-Mar-09 25-Jun-10 28-Mar-12 25-Jun-13	599 599 589	7.62 *** 7.91	- 72.1	- 7.86	12.6	383	Lau flau cattle seiste eriden.
	12-Mar-09 25-Jun-10 28-Mar-12	599 599	7.62	-	-			Low flow, cattle prints evident
	12-Mar-09 25-Jun-10 28-Mar-12 25-Jun-13 15-May-14 26-Feb-16	599 599 589 552 1022	7.62 *** 7.91 8.50 6.37	72.1 39.5 84	7.86 4.05 7.34	12.6 13.9 17.6	383 359 664	Large pool spilling down slope, duckweed, cow hoof imprints, water brown- clear
	12-Mar-09 25-Jun-10 28-Mar-12 25-Jun-13 15-May-14 26-Feb-16 18-Jan-17	599 599 589 552 1022 674	7.62 *** 7.91 8.50 6.37 7.88	72.1 39.5 84 52	7.86 4.05 7.34 2.55	12.6 13.9 17.6 19.7	383 359 664 438	Large pool spilling down slope, duckweed, cow hoof imprints, water brown-
	12-Mar-09 25-Jun-10 28-Mar-12 25-Jun-13 15-May-14 26-Feb-16	599 599 589 552 1022	7.62 *** 7.91 8.50 6.37	72.1 39.5 84	7.86 4.05 7.34	12.6 13.9 17.6	383 359 664	Large pool spilling down slope, duckweed, cow hoof imprints, water brown- clear Large pool, no flow observed. Water pooled in cow hoof prints to half way down slope.
	12-Mar-09 25-Jun-10 28-Mar-12 25-Jun-13 15-May-14 26-Feb-16 18-Jan-17 9-Oct-17	599 599 589 552 1022 674	7.62 *** 7.91 8.50 6.37 7.88 6.97 7.8	72.1 39.5 84 52	7.86 4.05 7.34 2.55	12.6 13.9 17.6 19.7	383 359 664 438 426 435	Large pool spilling down slope, duckweed, cow hoof imprints, water brown- clear Large pool, no flow observed. Water pooled in cow hoof prints to half way down slope. Vegetation and spring both appear very healthy as per last time. Large pool and boggy in area. Cattle trough full so no flow observed. Large pool and boggy in area. Cattle trough full so no flow observed.
	12-Mar-09 25-Jun-10 28-Mar-12 25-Jun-13 15-May-14 26-Feb-16 18-Jan-17 9-Oct-17 3-Jul-18 8-Jan-19	599 599 589 552 1022 674 655 669 784	7.62 *** 7.91 8.50 6.37 7.88 6.97 7.8 7.39	- 72.1 39.5 84 52 101 200 -430	7.86 4.05 7.34 2.55 7.30 8.31 5.10	12.6 13.9 17.6 19.7 14.5 10.4 18.2	383 359 664 438 426 435 510	Large pool spilling down slope, duckweed, cow hoof imprints, water brownclear Large pool, no flow observed. Water pooled in cow hoof prints to half way down slope. Vegetation and spring both appear very healthy as per last time. Large pool and boggy in area. Cattle trough full so no flow observed. Large pool and boggy in area. Cattle trough full so no flow observed. Black/clear, no odour, low-medium turbidity
	12-Mar-09 25-Jun-10 28-Mar-12 25-Jun-13 15-May-14 26-Feb-16 18-Jan-17 9-Oct-17	599 599 589 552 1022 674 655	7.62 *** 7.91 8.50 6.37 7.88 6.97 7.8	- 72.1 39.5 84 52 101 200	7.86 4.05 7.34 2.55 7.30 8.31	12.6 13.9 17.6 19.7 14.5	383 359 664 438 426 435	Large pool spilling down slope, duckweed, cow hoof imprints, water brown- clear Large pool, no flow observed. Water pooled in cow hoof prints to half way down slope. Vegetation and spring both appear very healthy as per last time. Large pool and boggy in area. Cattle trough full so no flow observed. Large pool and boggy in area. Cattle trough full so no flow observed.

Table 4- Historic Field Parameters Recorded at Spring Locations Pakenham Quarry

Spring Number	Date	Electrical Conductivity	pН	Redox Potential	Dissolved Oxygen	Temperature	TDS*	Observations
		μS/cm		mV	mg/L	°C	mg/L	
SP04	17-Dec-01	1206	7.11	196	2.05	17.1	784	
	22-Feb-02	928	7.08	185	3.75	21.8	603	
	12-Jun-02					wet in this area.		
	30-Jan-03	1359	7.58	145	6.08	18.1	883	
	27-Jun-03	1096	7.89	176	8.07	11.5	712	
20 4/21)	21-Jul-04	1031	8.84	296		11.6	670	North and discharge point law to no flow
P04(N)	12-Mar-09	1469	7.43	-	-	-	955	Northern discharge point, low to no flow
P04 (S)	12-Mar-09	1342	7.69	-	-	-	872	Southern discharge point, low flow Low flow, parameters taken from groundwater discharge pooling in hoof
	25-Jun-10	1080	6.75	_	_		702	impressions
	28-Mar-12	1099	***	-		19.5	714	impressions
	25-Jun-13	1414	7.39	15.5	0.00	14.9	919	
	15-May-14	875	7.43	-43	4.05	12.7	569	No measurable flow, stagnant
	26-Feb-16	1078	6.80	97	1.24	17.8	701	Small puddle of water (<30cm ² , and <5cm deep), wet, marshy grass, water clear
	18-Jan-17	1004	7.92	65	4.33	20.3	653	Small puddle; clear, marshy, overgrown and boggy; around 30 cm2 x 5 cm deep.
	9-Oct-17	1498	6.89	232	3.33	14.5	974	Shallow pool (~5cm) and very boggy in area. Vegetation healthy.
	3-Jul-18				egetation hea	lthy.		Dry Spring, vegetation healthy
	8-Jan-19		S	pring dry. V	egetation hea	lthy.		Dry
	18-Jul-19		S	pring dry. V	egetation hea	lthy.		Dry Spring, vegetation healthy though overgrown
	16-Dec-19		S	pring dry. V	egetation hea	lthy.		Slightly damp seep observed.
	6-Nov-20		S	pring dry. V	egetation hea	lthy.		Thicker vegetation. Sign reads Spring 3
SP05	21-Nov-01	434	6.93	107	5.04	16.6	282	
	17-Dec-01	2350	6.92	206	5.24	17.3	1528	
	22-Feb-02	487	6.76	207	1.77	22.0	317	
	12-Jun-02	Co	uld not find	any signs o	f flow, ground	wet in this area.		
	30-Jan-03		No obvious	water even		out area green		
	27-Jun-03	612	7.85	212	6.01	10.2	398	
	21-Jul-04	280	7.34	280	**	9.9	182	
	12-Mar-09		Co	ould not loca	te, no obvious	flow		
	25-Jun-10		Co	ould not loca	te, no obvious	flow		No flow
	28-Mar-12				ind signs of flo	W		
	25-Jun-13				ot be located			
	15-May-14			Sp	ring dry			
	26-Feb-16				ring dry			
	18-Jan-17		N	o parametei	s could be tal	en.		Muddy and minor water pooling in cow hoof prints.
	9-Oct-17			Sp	ring dry			Very boggy in area, no large pool observed. Large boggy area with the only pooling in cattle hoof depressions. Unable to get a large enough pool to take
	0.1:140			oring dry \/	agatation has	lthy		reliable parameters.
	3-Jul-18				egetation hea			Dry Spring, vegetation healthy
	8-Jan-19				egetation hea			Dry Control of the standard of
	18-Jul-19				egetation hea egetation hea			Dry Spring, vegetation healthy though overgrown
	16-Dec-19 6-Nov-20				egetation hea			Tall vegetation. No damp ground observed. Thicker vegetation. Sign reads Spring 1.
SP06	4-Oct-01	574	7.65	174	**	16.5	373	Thicker vegetation. Sign reads Spring 1.
3F00	21-Nov-01	477	7.19	135	6.39	20.9	310	
	17-Dec-01	638	7.04	195	3.22	21.5	415	
	22-Feb-02	701	7.41	170	2.17	24.3	456	
	30-Jan-03	720	8.01	103	5.75	17.0	468	
	27-Jun-03	785	6.54	234	5.86	10.5	510	
	21-Jul-04	463	8.01	315	**	11.7	301	
	12-Mar-09	.00	0.01		o flow		001	Dry, some subsurface flow assumed
	25-Jun-10	660	7.07	-	-	-	429	
	28-Mar-12	,			o flow			
	25-Jun-13	388	7.12	51.9	5.30	16.6	252	
	15-May-14	527	7.58	-40.5	13.00	13.6	343	No measurable flow, stagnant
	26-Feb-16	846	6.98	143.0	3.86	22.2	550	Pool of water, 10x5m, duckweed, water clear to moderate turbidity
	18-Jan-17	457	8.29	58	8.70	25.4	297	Pool of water, 10 x 5 m, with duckweed.
	9-Oct-17				be accessed			
		540	7.00					
	3-Jul-18	543	7.32	222	8.52	9.8	353	Stagnate water, very boggy and pool approx. 15-20m2 and 0.5 deepest poir
	8-Jan-19	592	8.1	38.7	10.62	22.3	385	Brown, no odour, low-medium turbidity
	18-Jul-19	417.9	7.68	36.1	9.01	9.4	272	Brown, no odour, low turbidity, boggy
	16-Dec-19	437.5	7.88	49.3	7.64	17.5	284	Standing water. Livestock pugging evident.
	6-Nov-20	386	7.67	18.3	-	15	251	Standing water. Livestock pugging evident.
SP07	4-Oct-01	758	7.74	166	**	15.4	493	. 55 5
	21-Nov-01	406	7.05	110	7.03	21.1	264	
	12-Jun-02	627	7.04	218	3.45	13.2	408	
	12-Mar-09	,			o flow			Dry, some subsurface flow assumed
	25-Jun-10	493	6.14	-	-	-	320	Significant pooling in valley floor
	28-Mar-12	831	***	-	-	16.4	540	
	25-Jun-13	251	7.56	98.9	10.55	14.6	163	
	15-May-14				o flow			No flow, very shallow/small ponds, parameters not possible
	26-Feb-16				Dry			
	18-Jan-17	İ			Dry			
	9-Oct-17			Not able to	o be accessed	d		
	3-Jul-18				o be accessed			
	8-Jan-19				o be accessed			-
								Dry and no sign of water in valley going towards dam. Large amounts of
	18-Jul-19				Dry			blackberry plants and some dumped rubbish in valley.
	16-Dec-19			Drv / N	ot identified			No damp ground observed.
	6-Nov-20				ot identified			Damp patches. No spring positively identified.
SP08	21-Nov-01	1748	7.12	118	4.60	17.9	1136	
	17-Dec-01	642	7.12	194	2.95	19.2	417	
	22-Feb-02	611	7.11	131	7.83	25.2	397	
	12-Jun-02	731	7.36	201	3.61	12.6	475	
	30-Jan-03	880	7.60	122	4.76	18.4	572	
			6.73	232	6.98	9.6	717	
	27-Jun-03	1103	0.7.3					

Table 4- Historic Field Parameters Recorded at Spring Locations Pakenham Quarry

Spring	Date	Electrical	рН	Redox	Dissolved	Temperature	TDS*	Observations
Number		Conductivity		Potential	Oxygen			
		μS/cm		mV	mg/L	°C	mg/L	
	12-Mar-09			N	o flow			Dry, no indication of recent flow
	25-Jun-10			N	o flow			No flow
	28-Mar-12	706	***	-	-	16.4	459	
	25-Jun-13	457	7.57	100.3	10.42	14.6	297	
	15-May-14	606	7.88	32	13	13	394	No measurable flow, stagnant. Cattle prints evident
	26-Feb-16	1369	6.29	116	4.7	22.1	890	Hoof indentations, area marshy.
	18-Jan-17	675	7.82	64	6.16	25.4		Water pooling in dozens of small locations, with minor flow in parts.
	9-Oct-17			Not able to	be accessed	3		
	3-Jul-18	504	6.62	222	5.76	8.6	328	Large wetland with alot of reeds, clear/orange tinge, water, no odour and suspended solids.
	8-Jan-19	1103	7.79	86.2	6.98	21.7	717	Overgrown, brown/clear, no odour, low-medium turbidity
	18-Jul-19	396.4	7.36	42.1	8.31	10.3	258	Reeds, no odour, low turbidity, clear
	16-Dec-19	631	7.94	46.9	9.61	16.9	410	Standing water in pond. Low flow down slope. Oxidised iron apparent in stream.
	6-Nov-20	655	7.51	-54.7	-	14	426	Flowing approx 0.1-0.2L/s. Standing water.
SP09	22-Feb-02	229	6.90	198	6.90	23.3	149	
	12-Jun-02	Co				wet in this area.		
	30-Jan-03				igns of flow, a			
	27-Jun-03	759	6.40	142	8.23	10.6	493	
	21-Jul-04	909	7.04	254	4.52	8.9	591	
	12-Mar-09			N	o flow	1		Dry, subsurface flow assumed
	25-Jun-10							Low to moderate flow with ponding below at the break of slope, parameters
		550	6.66	-	-		358	from discharge zone
	28-Mar-12	676		- 400.7	-	20	439	
	25-Jun-13	899	8.56	133.7 -40	10.06 1.7	15.9	584 684	Very low flow, doesn't now appear to be a spring
	15-May-14	1053	6.68	-40	1.7	15.4	084	Measurement collected at large pond with reeds, clear.
	26-Feb-16	1798	6.40	-22	0.26	22.2	1169	Unlikely that the pond is reflective of seepage only. Will be collecting rainfall and run off also.
	18-Jan-17	860	8.36	65	12.23	22.2	559	Large pond. Spring area cannot be observed.
	9-Oct-17	1185	7.33	85	4.44	16.4	770	Former spring 9 is now a small wetland. Wetland full with water. Highest water level observed in the area. Vegetation very healthy and wildlife.
	3-Jul-18	1169	5.16	199	6.47	10.8	760	Small wetland full of water. Vegetation very healthy due to large amount of water
	8-Jan-19	1163	7.63	86.7	6.58	21.5	756	Black/clear, no odour, low-medium turbidity
	18-Jul-19	780	7.53	-8.8	10.24	9.4	507	Large pond, cloudy/grey no-odour, low turbidity
	16-Dec-19	1231	7.59	-2	6.81	18.4	800	Wetland. Reeds and other vegetation healthy.
	6-Nov-20	556	6.96	-2	8.26	14.2	361	Vegetated wetland. Standing water. Sign reads Spring 10
SP10	19-Apr-02	2819	6.15	260	9.52	17.4	1832	l system of the
	12-Jun-02	2640	6.80	230	7.20	10.6	1716	
	30-Jan-03	2292	7.43	43	6.15	24.6	1490	
	27-Jun-03	1167	6.52	137	8.63	10.6	759	
	21-Jul-04	374	7.71	282	9.13	9.2	243	
	12-Mar-09				o flow			Spring dry, sample taken from dam fed by spring
	25-Jun-10	790	7.03	-	-	-	514	Low flow, parameters from discharge pooling in cattle hoof impression
	28-Mar-12	1207	7.07	- 20.0	-	19.8	785	
	25-Jun-13	578	7.37	29.8	6.99	11.3	376	
	15-May-14			эр	ring dry	1		
	26-Feb-16	1616	6.34	73	8.48	19.7	1050	Hoof indentations with water pooling in them- about 5cm deep, water clear.
	18-Jan-17			Sp	ring dry			Dry- spring area cannot be observed.
	9-Oct-17			Water a	as per SP09			Boggy area that feeds the wetland at the location of former Spring 9. Vegetation healthy and very wet and boggy. No parameters taken and water only pooled in small amounts and the same water feeds spring 9 wetland.
	3-Jul-18		N		s could be tak	sen.		Boggy area that feeds the wetland at the location of former Spring 9. Vegetation healthy and very wet and boggy. No parameters taken and water only pooled in small amounts and the same water feeds spring 9 wetland
	8-Jan-19				ring dry			Dry
	18-Jul-19				ring dry			Dry. Vegetation healthy
	16-Dec-19				ring dry			Damp seep in embankment.
l l	6-Nov-20	1		Sp	ring dry			Damp seep in embankment.

^{*} TDS estimated by electrical conductivity x 0.65
**Dissolved Oxygen not recorded as probe malfunctioning
***pH readings not reported due to probe error

Groundwater salinity data

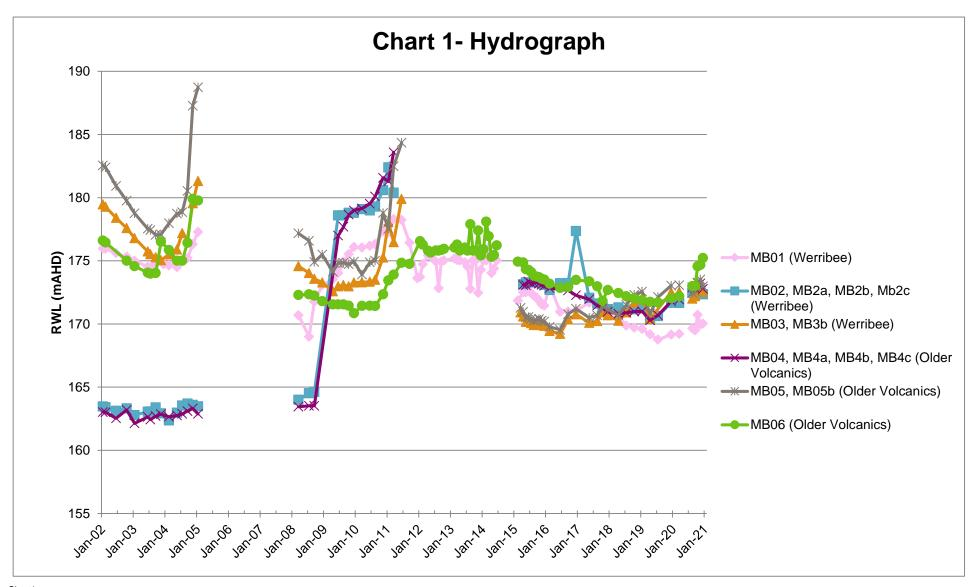
Table 5 - Historical groundwater bore development data

BORE ID	DATE	EC (µS/cm)	TDS* (mg/L)
MB04C	18/01/2017	3461	2318.87
MB02C	18/01/2017	2964	1985.88
MB02B	21/10/2014	2017	1351.39
MB04B	23/10/2014	2161	1447.87
MB03B	28/10/2014	1702	1140.34
MB05B	28/10/2014	1806	1210.02

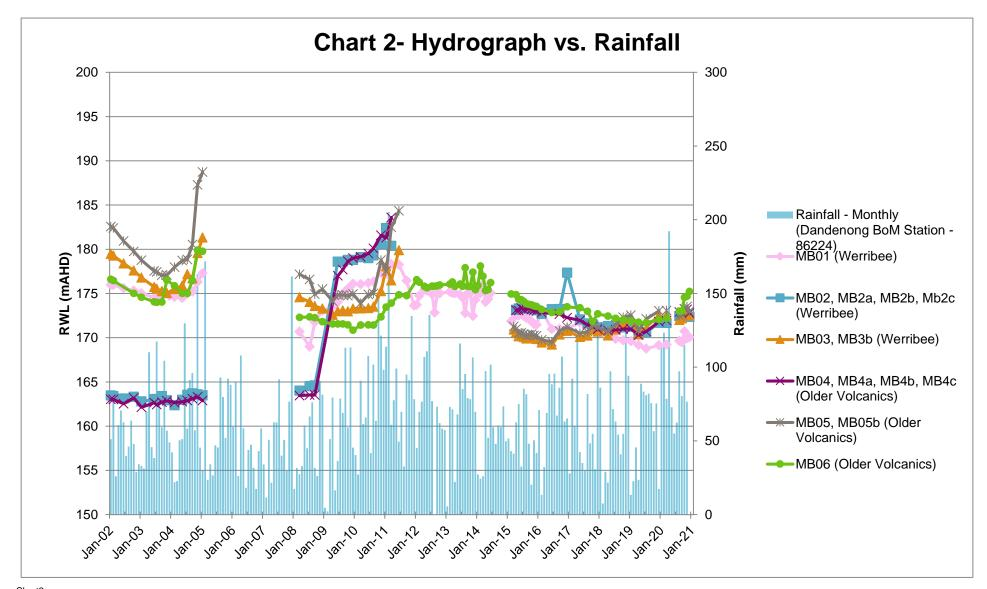
^{*} TDS calculation = EC (uS/cm) X 0.67

Attachment 3 Charts

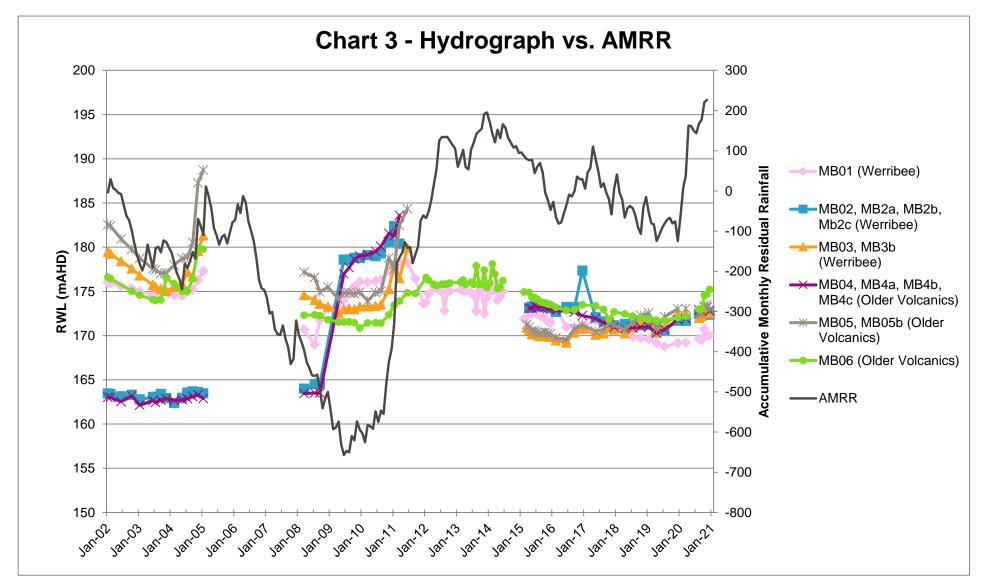


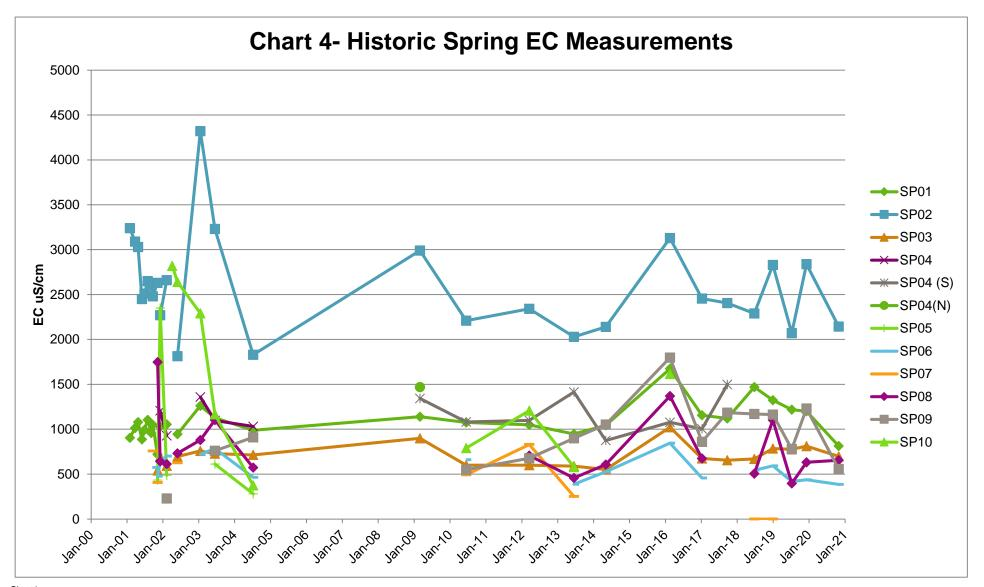




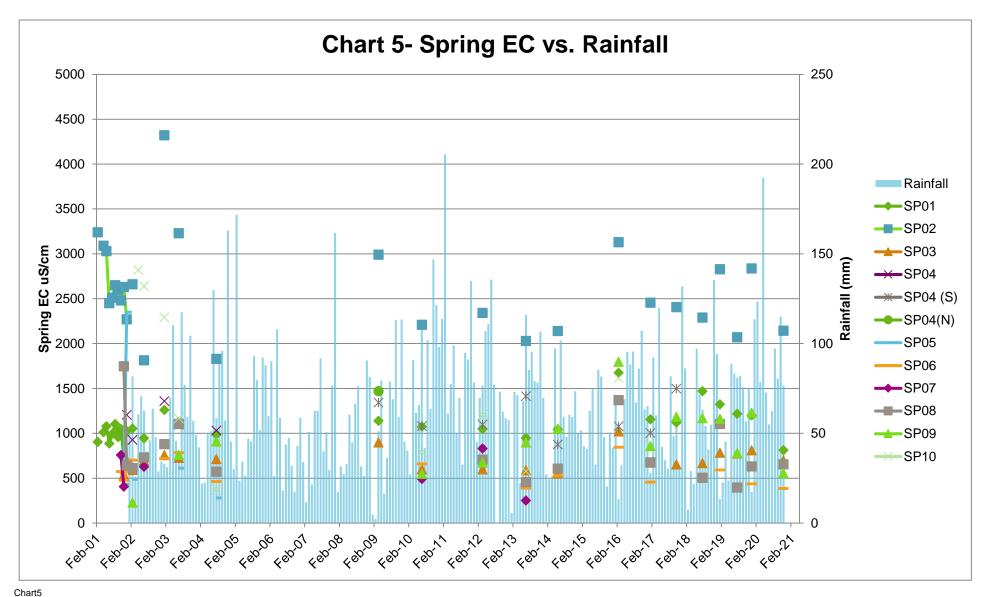




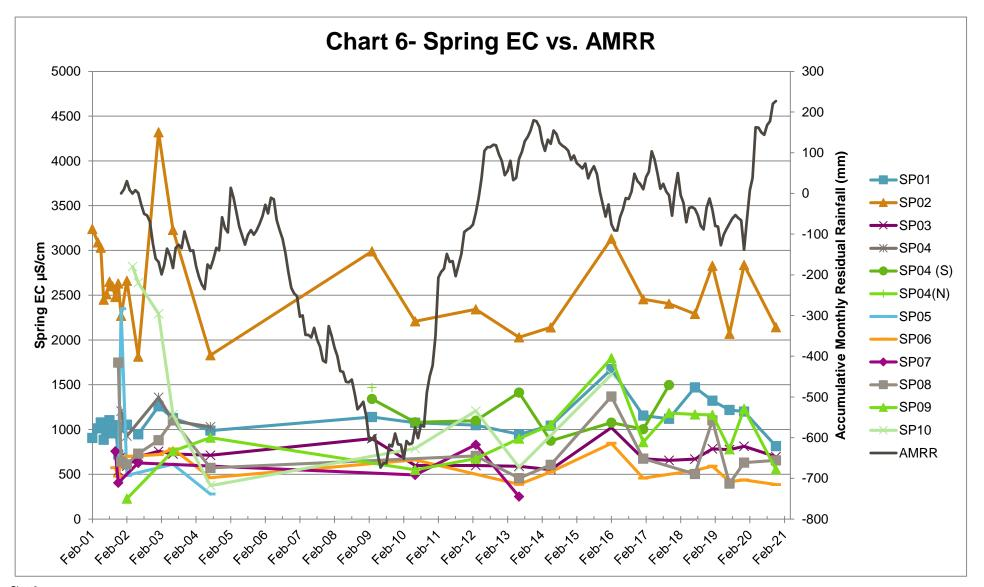


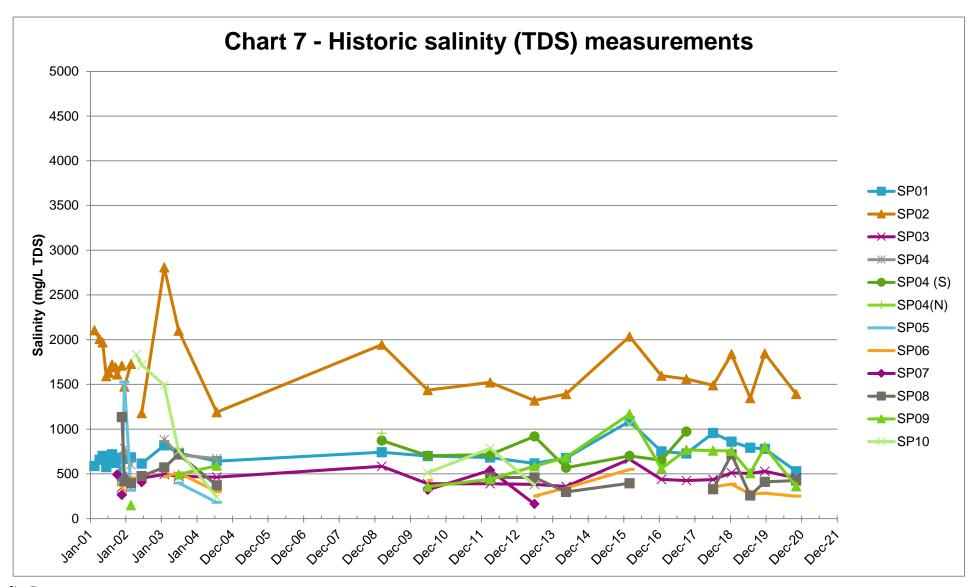












Attachment 4 Site photographs



Attachment 4 Site Photographs














Plate 2 Spring 2





Plate 3 Spring 3







1





Plate 4 Spring 4











No photo

6

Plate 6 Spring 6

Plate 7

Spring 7



\\AUMEL1FP001.AU.AECOMNET.COM\Jobs\43283833\5 WIP\Deliverables\Groundwater 2020\Att 4 Plates\Attachment 4 Site Photographs.docx Revision 0 – 06-Nov-2020
Prepared for – Holcim – ABN: NA











Plate 8 Spring 8





8



Plate 9 Spring 9 2020 Spring Survey







Plate 10 Spring 10

Attachment 5

Areas of Progressive Stripping and Revegetation

